Influence of abiotic factors on the composition of fish assemblages in the Aracá-Demeni sub-basin of the middle Negro River

Influência de fatores abióticos na composição das assembleias de peixes na sub-bacia Aracá-Demeni no médio rio Negro

L. C. F. Sambora b 💿, J. Aguiar-Santos * 💿, F. K. Siqueira-Souza 💿 and C. E. C. Freitas 💿

^aUniversidade Eduardo Mondlane – UEM, Escola Superior de Desenvolvimento Rural – ESUDER, Inhambane, Moçambique ^bUniversidade Federal do Amazonas – UFAM, Programa de Pós-graduação em Ciência Animal e Recursos Pesqueiros, Manaus, AM, Brasil ^cUniversidade Federal do Maranhão, Laboratório de Organismos Aquáticos, São Luís, MA, Brasil

⁴Universidade Federal do Amazonas – UFAM, Faculdade de Ciências Agrárias, Departamento de Ciências Pesqueiras, Manaus, AM, Brasil

Abstract

We evaluated the influence of flooding and receding comparison and spatial variation on the composition and structure of fish assemblages in blackwater and clearwater rivers of the Aracá-Demeni sub-basin in the middle Negro River, Amazonas state, Brazil. The collections were carried out during the falling-water period (November 2018) and the rising-water period (April 2019) using gillnets with meshes ranging from 30 to 120mm stretched mesh size. Ecological estimates of richness, equitability, the Shannon-Wiener diversity index, and the Berger-Parker index showed no significant differences between the periods. The composition of the ichthyofauna showed variations between the falling-water period goes substitution, with spatial turnover accounting for most of the estimate. The identification of these patterns and of the responsible factors are fundamental for the definition of conservation strategies, especially in an ecosystem whose dynamics can be influenced by climate change through changes in the intensity of the flood pulse and connectivity.

Keywords: ichthyofauna, Amazon basin, beta diversity, seasonality.

Resumo

Avaliamos a influência da variação entre os períodos de enchente e vazante e espacialmente na composição e estrutura das assembleias de peixes em rios de águas pretas e claras da sub-bacia Aracá-Demeni no médio rio Negro, Amazonas, Brasil. As coletas foram realizadas durante o período de vazante (novembro de 2018) e o período de enchente (abril de 2019) utilizando redes de espera com malhas variando de 30 a 120mm entre nós opostos. As estimativas ecológicas de riqueza, equitabilidade, índice de diversidade de Shannon-Wiener e índice de Berger-Parker não apresentaram diferenças significativas entre os períodos. A composição da ictiofauna apresentou variações entre os períodos de vazante e enchente. A diversidade beta na sub-bacia Aracá-Demeni é quase totalmente causada pela substituição de espécies, com a renovação espacial respondendo pela maior parte da estimativa. A identificação desses padrões e os fatores responsáveis são fundamentais para a definição de estratégias de conservação, principalmente em um ecossistema cuja dinâmica pode ser influenciada pelas mudanças climáticas por meio de mudanças na intensidade do pulso de inundação e conectividade.

Palavras-chave: ictiofauna, bacia amazônica, diversidade beta, sazonalidade.

1. Introduction

The structure and composition of fish assemblages of Amazon basin are influenced by the characteristics of the waters, which were determined by the geological processes of basin formation (Siqueira-Souza et al., 2021). However, fish assemblages are also influenced by the flood pulse (Junk et al., 1989), which cyclically alters the landscape of the aquatic environments of the plains adjacent to the large rivers and promotes changes in habitat availability, connectivity patterns between biotopes, food availability and the physicochemical characteristics of the water (Affonso et al., 2015; Correa et al., 2008; Hurd et al., 2016; Silva et al., 2021; Siqueira-Souza et al., 2016, 2021). It is, therefore, home to a high diversity of fish, with more than 2,700 described species, of which 1,696 are endemic (Dagosta and De Pinna, 2019; Reis et al., 2016). The floodplains adjacent to the large Amazonian rivers has a wide variety of aquatic habitats which environmental conditions and connectivity patterns are influenced by the annual variation of the river level (Hurd et al., 2016; Junk et al., 1989).

*e-mail: jamersonaguiar1@gmail.com Received: April 20, 2023 – Accepted: July 27, 2023

 \odot \odot

This is an Open Access article distributed under the terms of the Creative Commons Attribution License, which permits unrestricted use, distribution, and reproduction in any medium, provided the original work is properly cited.

In the low-water period, due to the retraction of the waters, there is an increase in the density of individuals that results in an increase in the intensity of predation (Freitas and Garcez, 2004). In this phase of the cycle, the fish take refuge in the main channel of the river or are isolated in lakes with low water volume until the beginning of the rising-water period (Freitas and Garcez, 2004), at which time the renewal of water and the entry of nutrients into the habitats of the plain occurs, thus benefiting aquatic organisms (Freitas et al., 2010). Oppositely, in the high-water period, the flooding process occurs from the main channel of the river in the direction of the adjacent floodplain, which increases the connectivity between the diverse habitats that make up these flooded areas. With the increase in the river level, the fish assemblages have a greater dispersion area for feeding, reproduction, and refuge against predators (Freitas et al., 2010; Röpke et al., 2015; Silva et al., 2021). This dynamic promotes biotic homogenization (Petsch, 2016) and reduces alpha diversity, however, depending on the degree of connectivity between habitats there is a greater difference in species composition, thus influencing the structure of the metacommunity (Virgilio et al., 2022).

Local factors act in different ways. During the low water period, the water temperature and transparency are higher. However, in the high-water period, the water becomes less transparent and experiences a higher concentration of phosphorus. These environmental modifications influenced by the hydrological cycle change altering the physical and chemical characteristics of the habitats (Thomaz et al., 2007) and the fish composition between months of low water levels and months of high water (Röpke et al., 2015; Silva et al., 2013). The flood pulse influences the environmental heterogeneity by distinct ways along the hydrological cycle (Junk et al., 1989).

The Negro River is the second largest tributary of the Amazon River, and its basin has a high richness of fish species that inhabit various bodies of water, including rivers, lakes, streams, and floodplains (Beltrão et al., 2019; Goulding et al., 1988). Among the many rivers that make up the Negro River basin, the Aracá-Demeni sub-basin, located on the left bank of the middle stretch of the Negro River, stands out. This sub-basin consists of two rivers with distinct physicochemical characteristics, the Aracá River, with typically black waters, and the Demeni River, with clear waters.

The existence of two rivers with distinct limnological characteristics, which are located within the same sub-basin, provides the opportunity to compare the influence of flooding and receding comparison and spatial factors on the composition and structure of fish assemblages at this spatial scale. In this situation, we addressed the following question: Is it possible that connectivity between habitats in the same subbasin reduces heterogeneity among those habitats and has no effect on fish species composition between sub-basins? If the answer is yes, the effects of the flood pulse would still be predominant in the structuring of the fish assemblages of the rivers of the sub-basin. It is recognized that the factors that act on the diversity of Amazonian fish act at different scales (Freitas et al., 2014), with the predominance of different processes on regional

diversity. Thus, if spatial effects are influential to the fish diversity patterns, they should be considered in plans for the conservation of aquatic biodiversity. In view of this, we tested the hypotheses that seasonal and spatial factors, or their interaction are determinants for structuring fish assemblages in aquatic environments with distinct limnological characteristics in a sub-basin of the middle Negro River (Amazon basin). We also considered that the existence of environmental filters, determined by the spatial factor, would favor a greater component of species substitution (turnover) in beta diversity, which might be magnified by seasonal dynamics.

2. Methods

2.1. Study area

The study was carried out in a sub-basin of the Middle Negro River that is formed by two main tributaries: the Demeni and Aracá Rivers (Figure 1). They are an environment that has high fish diversity (Beltrão et al., 2019) since they are formed by different habitats such as small streams, tributary rivers, seasonal beaches, lakes, and seasonally flooded forests (Noveras et al., 2012). The Demeni River has limnological characteristics that are distinct from other rivers of the Negro River basin, and presents clear water, with a higher suspended sediment load when compared to the blackwater rivers of the same watershed basin. In the rainy season, its waters can become cloudy due to increased suspended material in the water column. Clear rivers have low conductivity (~ 10.0 µS/cm) and pH values that are slightly acid (De Oliveira et al., 2011; Sioli, 1984). The Aracá River is a typical blackwater river, with a low concentration of nutrients, acidic pH and high concentrations of humic and organic acids (Goulding et al., 1988; Ríos-Villamizar et al., 2022).

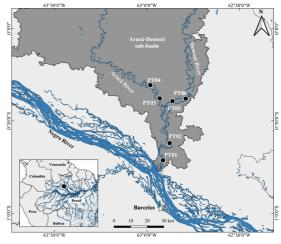


Figure 1. Location of the sampling sites in the middle Negro River, municipality of Barcelos, Amazonas, Brazil. PT01, PT02 = confluence of the Aracá River and the Demeni River (mixed water), PT03, PT04 = Aracá River (blackwater), PT05, PT06 = Demeni River (clearwater).

2.2. Data collection

The sampling was carried out in the periods of falling water (November 2018) and rising water (April 2019), at six collection points: two points on the Demeni River, two on the Aracá River and two points below the confluence of both rivers. The total effort corresponds to 12 collections (Figure 1).

The sampling consisted of experimental fisheries carried out with gillnets 2 meters high and 15 meters long, and mesh sizes with 30, 40, 50, 60, 70, 80, 90, 100, 110 and 120 mm between opposite knots in all the collections points. The gillnets were installed at dawn (05:00 to 09:00) and at early evening to night (17:00 to 21:00), making a standardized total time of eight hours per day in each fishery. The fish caught were sorted and identified in the field with the help of ichthyological keys and supporting literature (van der Sleeg and Albert, 2017).

The measurement of environmental variables measured out once before the end of the fisheries at all sampling sites. Temperature, dissolved oxygen and pH were measured with a multiparameter probe (Hanna YSI, 55/12FT). Transparency was measured using a Secchi disk in the period of highest solar incidence.

2.3. Data analysis

The following ecological descriptors of fish assemblages were estimated: richness (S), numerical abundance (N), the Shannon-Wiener diversity index (H') (Krebs, 1999), equitability by the Pielou index (J') (Magurran, 1988) and dominance by the Berger-Parker index (d) (Magurran, 1988). The potential species richness was estimated using the jackknife index (Magurran, 1988), which has the purpose of correcting the bias in the estimates and permits the comparison among the sites via the standard error (Magurran, 1988). To test the hypothesis of seasonal differences in ecological descriptors, Student's t-test was used. The assumptions of normality and homoscedasticity were tested using the Shapiro-Wilk and Levene tests, respectively.

The number of common and unique species among the three sampling sites and between the two periods were identified in Venn diagrams. The species abundance matrix per sampling was standardized using Hellinger's distance, which is a Euclidean distance between sites where the abundance values are first divided by the site total abundance, and the result is square root transformed (Borcard et al., 2011). Data was then tested for homogeneity of covariance matrices using the Betadisper function in the Vegan package (Anderson, 2006; Oksanen et al., 2020). Then, a distance matrix was constructed from the standardized abundance matrix using the Bray-Curtis coefficient. A permutational analysis of variance (PERMANOVA) two-way, considering 5,000 permutations (Anderson, 2001), was used to test the hypotheses of seasonal and spatial effects on the composition of fish assemblages. The response variable was the distance matrix, and the factors were: the period, with two levels related to falling and rising water; and the sampling site, with three levels: Aracá River, Demeni River, and the section below these, named the confluence. Subsequently, a redundancy analysis (RDA) was used in order to identify which environmental variables (temperature, pH, dissolved oxygen, and conductivity) influence the differences observed in the PERMANOVA.

Beta diversity, which is assumed to be the variation in the species composition of the assemblages, was calculated for the sampled sites. Multi-site dissimilarity was calculated using the Sorensen index (B_{SOR}) as a measure of total beta diversity. The turnover component (taxon substitution) was calculated using Simpson's dissimilarity index (B_{SIM}), and the nesting component (taxon loss) was calculated using the Sørensen dissimilarity (B_{SNF}) (Baselga, 2010).

All analyses were performed using the statistical program R 4.0.2 (R Core Team, 2020), using the Vegan packages (Oksanen et al., 2020) for the ecological estimates, PERMANOVA and RDA, and Biodiversity and Betapart (Baselga and Orme, 2012) for beta diversity estimates.

3. Results

A total of 3,178 individuals were collected, which were distributed in 7 orders, 23 families, and 128 species. The order Characiformes presented the highest richness, with 12 families and 68 species, followed by Siluriformes, with 4 families and 37 species, and Cichliformes with 1 family and 16 species. The richest families were Serrasalmidae (S = 21), Cichlidae (S = 16), and Pimelodidae (S = 15) (Table S2). The families with the highest abundance were Serrasalmidae (n = 441), Auchenipteridae (n = 382), Triportheidae (n = 333), and Hemiodontidae (n = 322). The ten most abundant species were Ageneiosus inermis (Linnaeus, 1766) (n = 242), Hemiodus unimaculatus (Bloch, 1794) (n = 182), Serrasalmus rhombeus (Linnaeus, 1766) (n = 174), Cyphocharax abramoides (Kner, 1858) (n = 162), Agoniates halecinus Müller and Troschel, 1845 (n = 158), Triportheus albus Cope, 1872 (n = 147), Serrasalmus gouldingi Fink and Machado-Allison, 1992 (n = 123), Acestrorhynchus falcirostris (Cuvier, 1819) (n = 101), Bryconops alburnoides Kner, 1858 (n = 98) and Cynodon gibbus (Agassiz, 1829) (n = 84).

The combined species richness for the two periods (rising and falling water) ranged from 19 to 58 species and the abundance ranged between 90 and 567 individuals, with no difference between the periods of the hydrological cycle (t = -1.0162, df = 9.868, P = 0.33 and t = -1.7741, df = 8.3217, P = 0.11), respectively (Table 1). In the rising-water period, the observed species richness was 89 and the estimated richness was 113 (standard error = 13) species. While in the falling-water season, the observed richness was 85 and the estimated richness was 117 (standard error = 20). No seasonal differences were observed for Shannon diversity (t = -0.90832, df = 8.5723, P = 0.38), equitability (t = -0.48487, df = 5.4821, P = 0.64) and Berger-Parker dominance (t = 1.435, df = 6.6274, P = 0.19) (Table 1).

We collected 46 species that were common to the two periods of the hydrological cycle, 39 species occurring only in the rising-water period and 43 species only in the falling-water period (Figure 2A). In the falling-water period, 16 species that were common to the three environments were collected, 19 were unique to the confluence region, 5 were unique to the Aracá River, and 12 were unique to the Demeni River (Figure 2B). During the rising-water period, there were 13 species that were common to the three environments, 13 were unique to the confluence region, 6 were unique to the Aracá River and 24 were unique to the Demeni River (Figure 2C).

	Confluence region				Aracá River				Demeni River			
	P1		P2		P3		P4		Р5		P6	
	F	R	F	R	F	R	F	R	F	R	F	R
Abundance (N)	473	90	567	271	124	97	155	118	236	392	550	105
Richness (S)	58	36	50	32	19	21	25	19	34	53	44	19
Shannon (H')	3.38	3.37	3.26	2.90	2.50	2.48	2.61	2.00	2.80	3.21	3.10	2.20
Pielou (J)	0.83	0.94	0.83	0.84	0.85	0.81	0.81	0.68	0.79	0.81	0.82	0.75
Berger-Parker (d)	0.14	0.09	0.12	0.17	0.18	0.29	0.19	0.45	0.24	0.18	0.10	0.29

Table 1. Ecological attributes of the fish assemblages of the Aracá-Demeni sub-basin in the periods of falling water (F) and rising water (R).

N = number of individuals; S = number of species; H' = Shannon index; J = Pielou index; d = Berger-Parker dominance. Sample sites: P1, P2, P3, P4, P5, P6.

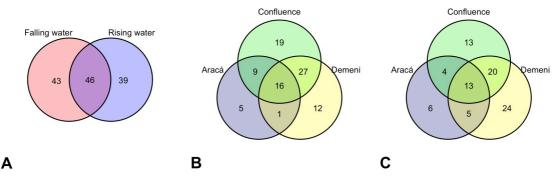


Figure 2. Venn diagrams indicating the number of fish species shared between periods (A), collected in the period of falling water (B) and rising water (C).

The premise of multi-homogeneity of variances was met (F = 2.22, df = 2, 6, p = 0.168) for the PERMANOVA, and the effect of the seasonal factor (Pseudo-F = 5.288, df = 1, 6 p < 0.001), of the spatial factor (Pseudo-F = 2.279, df = 2, 6, p = 0.003) and of the interaction between both (Pseudo-F = 1.901, DF = 2, 6, p = 0.016) was observed on the composition of fish assemblages.

Among the species with greater abundance in the period of the rising water, Chalceus epakros Zanata and Toledo-Piza, 2004, Chalceus erythrurus (Cope, 1870), Doras phlyzakion Sabaj Pérez and Birindelli, 2008, Geophagus surinamensis (Bloch, 1791), Hemiodus microlepis Kner, 1858, Platydoras costatus (Linnaeus, 1758) and Pterigoplichthys gibbiceps (Kner, 1854) stand out. In the low water period, Ageneiosus inermis (Linnaeus, 1766), Ageneiosus lineatus Ribeiro, Rapp Py-Daniel and Walsh 2017, Acarichthys heckelli (Müller and Troschel, 1849), Chalceus macrolepidotus Cuvier, 1818, Leptodoras praelongus (Myers and Weitzman, 1956), Potamorhina altamazonica (Cope, 1878) and Tetragonopterus argenteus Cuvier, 1816 stand out. All species had more than 20 individuals sampled, except for A. inermis and A. lineatus, which had 242 and 59 individuals, respectively. The total of 52 unique species were found in the study, eight in the

Aracá River, 16 in the region of confluence between the rivers, and, in the Demeni River, the greatest wealth of unique fish was 28 species (Table S2).

The environmental variables measured for each river and its confluence during the falling and rising water are resumed in Table S1. Redundancy Analysis (RDA) indicated that conductivity (Pseudo-F = 1.8765, df = 1, 7, p = 0.024) was the determining environmental variable for the differences observed between fish assemblages, with dissolved oxygen having a slight influence (Pseudo-F = 1.5451, df = 1, 7, p = 0.067). While pH (Pseudo-F = 0.8858, df = 1, 7, p = 0.671) and temperature (Pseudo-F = 1.2504, df = 1, 7, p = 0.212) had no significant effect. The seasonal factor was predominant in the ordering of the sampling units; however, the interaction between seasonality and location was evident with the greater dispersion of the sampling units during the period of falling water, compared to the period of rising water (Figure 3).

The total beta diversity was estimated as $B_{SOR} = 0.65$. The partitioning of total beta diversity shows that the spatial turnover is mainly responsible ($B_{SIM} = 0.53$). While the nestedness of species process B_{SNE} was 0.12. This result indicates a replacement of some species by others among sites and between seasons of the hydrological cycle.

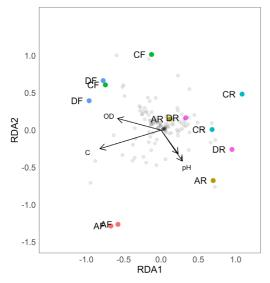


Figure 3. Redundancy analysis biplot grouping sample units. AF = Aracá River in the falling-water period; AR = Aracá River in the rising-water period; DF = Demeni River in the falling-water period; DR = Demeni River in the rising-water period; CF = Confluence in the falling-water period; CR = Confluence in the rising-water period; C = conductivity; pH = hydrogen potential; t = temperature; OD = dissolved oxygen.

4. Discussion

The fish assemblages in the Aracá-Demeni sub-basin are composed mainly of representatives of the Characiformes and Siluriformes orders, which corroborates with the results found by other authors for the Negro River Basin (Beltrão et al., 2019; Farias et al., 2017; Siqueira-Souza et al., 2021; Yamamoto et al., 2014), and conform to the pattern reported for the Neotropical region (Lowe-McConnell, 1999; Reis et al., 2003).

During the studied period, fish assemblages exhibited a diverse composition, with the presence of over 30 unique species in each phase of the hydrological cycle, which corroborates the importance of the hydrological regime in the structuring of fish assemblages in the Negro River (Beltrão et al., 2019; Goulding et al., 1988; Noveras et al., 2012; Röpke et al., 2015; Saint-Paul et al., 2000; Yamamoto et al., 2014). The rising-water period was represented by the highest abundance of Osteoglossum spp., Hemiodus spp., Chalceus spp., Hoplias malabaricus and Metynnis hypsauchen. Specimens of the Loricariidade family were also constant in this phase of the hydrological cycle. The arowanas (Osteoglossum spp.) and pacus (M. hypsauchen) exploit the flooded forest to feed mainly on fruits and insects that fall from the treetops (Goulding et al., 1988; Noveras et al., 2012; Saint-Paul et al., 2000). The traíra (H. malabaricus) is a carnivore that captures prey by ambush and may well use the period to catch small fish and shrimp in regions of aquatic vegetation (Luz-Agostinho et al., 2008).

In the falling-water period, the fish assemblages were composed mainly of species that are better adapted to the small-sized environment, especially carnivorous fish that can capture the prey that becomes more vulnerable, such as Cynodontidae (dogfish) and Serrasalmidae (piranhas). In addition, visually orientated predator species can successfully explore environments with high water transparency, such as the waters of the Negro River, which provide good visual acuity and capture orientation, especially for the Cynodontidae group (Melo et al., 2009). In this period, the efficiency of fisheries also increases, since fish are more vulnerable to fishing gear due to their concentrations caused by the retraction of the waters, which favors the capture of pelagic fish that live in schools, such as sardines (Triportheidae) and maparás (*Hypophthalmus* spp.) (Beltrão et al., 2019; Farias et al., 2017).

The similarity of the indices of diversity, dominance, and equitability in the two sampling periods demonstrates the process of species substitution that results in the maintenance of the general pattern of diversity, despite changes in species composition (Farias et al., 2017; Noveras et al., 2012; Yamamoto et al., 2014). According to Matthews (1998), this pattern is due to the greater number of species and reduced number of individuals, with few dominant species and many species with similar abundances. This characteristic favors the high diversity and the difference in the distribution pattern of the species in the two periods.

The complex system of waterbodies in the sub-basin, with distinct limnological characteristics, adds a diversification factor to the flood pulse effect, which is characterized by the interaction of these factors in the PERMANOVA and by the high value of beta diversity. In the Aracá-Demeni sub-basin, the variation in the species composition of the fish assemblages is caused by spatial substitution, thus reflecting the high proportion of endemic species in the Negro River basin (Beltrão et al., 2019; Reis et al., 2016). The species composition tends to replace along ecological gradients, which represents the effect of environmental differences between sampling units (Benone and Montag, 2021; Freitas et al., 2014; Siqueira-Souza et al., 2016). Other studies conducted in the Aracá-Demeni sub-basin found spatial differences in the trophic position of the predator Cichla temensis between the Aracá and Demeni Rivers, which could be related to their unique environmental characteristics and the type of prey available in each environment (Aguiar-Santos et al., 2018). Siqueira-Souza et al. (2016) detected the existence of differences in the fish species composition between three types of lakes in the floodplains of the Solimões River. The authors noticed that lakes located in a lowland area more distant from the river, with a constant presence of streams and greater transparency of water and dissolved oxygen levels, presented a different composition to lakes located on river islands and on the banks without connection to the drainage network.

Our results corroborate the assumption that the flood pulse acts as a structuring factor of the fish assemblages, with significant differences in the fish assemblages sampled in the two phases of the cycle, in addition to a dominance of the species turnover in beta diversity. The results indicate that the beta diversity, represented by the dissimilarity between the sampled environments, is higher in the period of falling water. Hurd et al. (2016) proposed that connectivity between the aquatic environments of the Amazon, determined by the geomorphology of the area and the intensity of the flood pulse, may result in metapopulational patterns. However, increased connectivity when the water level is higher promotes a homogenization of fish assemblages (Freitas et al., 2010). The homogenization effect of the flood increases similarity among fish assemblages minimizing biological interactions and inducing fish assemblages to begin a new process of structurization (Gomes et al., 2012). The identification of these patterns and of the responsible factors is fundamental for the definition of conservation strategies, especially in an ecosystem whose dynamics can be influenced by climate change through changes in the intensity of the flood pulse and connectivity.

Acknowledgements

We wish to thank all members of the field expeditions and students from Laboratório de Ecologia Pesqueira of the Universidade Federal do Amazonas for their involvement in field work. The first author was supported by a CAPES scholarship. Additional support came from Project POS-GRAD FAPEAM 2022/2023 – Resolution 005/2022.

References

- AFFONSO, I.P., AZEVEDO, R.F., DOS SANTOS, N.L.C., DIAS, R.M., AGOSTINHO, A.A. and GOMES, L.C., 2015. Pulling the plug: strategies to preclude expansion of dams in Brazilian rivers with high-priority for conservation. *Natureza & Conservação*, vol. 13, no. 2, pp. 199-203. http://dx.doi.org/10.1016/j.ncon.2015.11.008.
- AGUIAR-SANTOS, J., DEHART, P.A.P., POUILLY, M., FREITAS, C.E.C. and SIQUEIRA-SOUZA, F.K., 2018. Trophic ecology of speckled peacock bass *Cichla temensis* Humboldt 1821 in the middle Negro River, Amazon, Brazil. *Ecology Freshwater Fish*, vol. 27, no. 4, pp. 1076-1086. http://dx.doi.org/10.1111/eff.12416.
- ANDERSON, M.J., 2001. Permutation tests for univariate or multivariate analysis of variance and regression. *Canadian Journal of Fisheries* and Aquatic Sciences, vol. 58, no. 3, pp. 626-639. http://dx.doi. org/10.1139/f01-004.
- ANDERSON, M.J., 2006. Distance-based tests for homogeneity of multivariate dispersions. *Biometrics*, vol. 62, no. 1, pp. 245-253. http://dx.doi.org/10.1111/j.1541-0420.2005.00440.x. PMid:16542252.
- BASELGA, A. and ORME, C.D.L., 2012. betapart: an R package for the study of beta diversity. *Methods in Ecology and Evolution*, vol. 3, no. 5, pp. 808-812. http://dx.doi.org/10.1111/j.2041-210X.2012.00224.x.
- BASELGA, A., 2010. Partitioning the turnover and nestedness components of beta diversity. *Global Ecology and Biogeography*, vol. 19, no. 1, pp. 134-143. http://dx.doi.org/10.1111/j.1466-8238.2009.00490.x.
- BELTRÃO, H., ZUANON, J. and FERREIRA, E., 2019. Checklist of the ichthyofauna of the Rio Negro basin in the Brazilian Amazon. *ZooKeys*, vol. 881, pp. 53-89. http://dx.doi.org/10.3897/ zookeys.881.32055. PMid:31662611.
- BENONE, N.L. and MONTAG, L.F.A., 2021. Métodos quantitativos para mensurar a diversidade taxonômica em peixes de riachos. *Oecologia Australis*, vol. 25, no. 2, pp. 398-414. http://dx.doi. org/10.4257/oeco.2021.2502.11.

- BORCARD, D., GILLET, F. and LEGENDRE, P., 2011. *Numerical ecology with R.* Cham: Springer. Use R!, no. 2. http://dx.doi. org/10.1007/978-1-4419-7976-6.
- CORREA, S.B., CRAMPTON, W.G.R., CHAPMAN, L.J. and ALBERT, J.S., 2008. A comparison of flooded forest and floating meadow fish assemblages in an upper Amazon floodplain. *Journal of Fish Biology*, vol. 72, no. 3, pp. 629-644. http://dx.doi. org/10.1111/j.1095-8649.2007.01752.x.
- DAGOSTA, F.C.P. and DE PINNA, M., 2019. The fishes of the Amazon: distribution and biogeographical patterns, with a comprehensive list of species. *Bulletin of the American Museum of Natural History*, vol. 2019, no. 431, pp. 1-163. http://dx.doi. org/10.1206/0003-0090.431.1.1.
- DE OLIVEIRA, L.C., BOTERO, W.G., DOS SANTOS, A., CORDOVIL, M.C.O., ROCHA, J.C. and DA SILVA, H.C., 2011. Influência das características físico-químicas dos solos no ciclo hidrobiogeoquímico do mercúrio na região do Rio Aracá - AM. *Química Nova*, vol. 34, no. 8, pp. 1303-1308. http://dx.doi.org/10.1590/S0100-40422011000800002.
- FARIAS, E.U., LOEBENS, S.D.C., YAMAMOTO, K.C., SIQUEIRA-SOUZA, F.K., FREITAS, C.E.C., DOS ANJOS, H.D.B. and MAGALHÃES, E.R.S., 2017. Assembleia de peixes em lagos do rio Quiuini, um tributário do rio Negro, Amazonas, Brasil. *Biota Amazônia*, vol. 7, no. 1, pp. 74-81. http://dx.doi.org/10.18561/2179-5746/ biotaamazonia.v7n1p74-81.
- FREITAS, C.E.C. and GARCEZ, R., 2004. Fish communities of natural channels between floodplain lakes and Solimoes-Amazonas River (Amazon-Brazil). Acta Limnologica Brasiliensia, vol. 16, no. 3, pp. 273-280.
- FREITAS, C.E.C., SIQUEIRA-SOUZA, F.K., FLORENTINO, A.C. and HURD, L.E., 2014. The importance of spatial scales to analysis of fish diversity in Amazonian floodplain lakes and implications for conservation. *Ecology Freshwater Fish*, vol. 23, no. 3, pp. 470-477. http://dx.doi.org/10.1111/eff.12099.
- FREITAS, C.E.C., SIQUEIRA-SOUZA, F.K., GUIMARÃES, A.R., SANTOS, F.A. and SANTOS, I.L.A., 2010. Interconnectedness during high water maintains similarity in fish assemblages of island floodplain lakes in the Amazonian Basin. *Zoologia*, vol. 27, no. 6, pp. 931-938. http://dx.doi.org/10.1590/S1984-46702010000600014.
- FRICKE, R., ESCHMEYER, W.N. and FONG, J.D., 2020 [viewed 27 July 2023]. Genera/species by family/subfamily [online]. California Academy of Sciences. Available from: http://researcharchive.calacademy.org/ research/ichthyology/catalog/SpeciesByFamily.asp
- GOMES, L.C., BULLA, C.K., AGOSTINHO, A.A., VASCONCELOS, L.P. and MIRANDA, L.E., 2012. Fish assemblage dynamics in a Neotropical floodplain relative to aquatic macrophytes and the homogenizing effect of a flood pulse. *Hydrobiologia*, vol. 685, no. 1, pp. 97-107. http://dx.doi.org/10.1007/s10750-011-0870-6.
- GOULDING, M., CARVALHO, M.L. and FERREIRA, E.J.G., 1988. *Rio Negro, rich life in poor water: amazonian diversity and foofchain ecology as seen through fish communities.* The Hague: SPB Academic Publishing.
- HURD, L.E., SOUSA, R.G.C., SIQUEIRA-SOUZA, F.K., COOPER, G.J., KAHN, J.R. and FREITAS, C.E.C., 2016. Amazon floodplain fish communities: habitat connectivity and conservation in a rapidly deteriorating environment. *Biological Conservation*, vol. 195, pp. 118-127. http://dx.doi.org/10.1016/j.biocon.2016.01.005.
- JUNK, W.J., BAYLEY, P.B. and SPARKS, R.E., 1989. The flood-pulse concept in river-floodplain systems. *Canadian Special Publication* of Fisheries and Aquatic Sciences, vol. 106, pp. 110-127.
- KREBS, C.J., 1999. *Ecological methodology*. 2nd ed. California: Addison-Wesley Education Publishers, Inc.

- LOWE-MCCONNELL, R.H., 1999. Estudos ecológicos de comunidades de peixes tropicais. São Paulo: Edusp.
- LUZ-AGOSTINHO, K.D.G., AGOSTINHO, A.A., GOMES, L.C. and JÚLIO JÚNIOR, H.F., 2008. Influence of flood pulses on diet composition and trophic relationships among piscivorous fish in the upper Paraná River floodplain. *Hydrobiologia*, vol. 607, no. 1, pp. 187-198. http://dx.doi.org/10.1007/s10750-008-9390-4.
- MAGURRAN, A.E., 1988. Ecological diversity and its measurement. Princeton: Princeton University Press. http://dx.doi. org/10.1007/978-94-015-7358-0.
- MATTHEWS, W.J., 1998. Patterns in freshwater fish ecology. London: Chapman & Hall. http://dx.doi.org/10.1007/978-1-4615-4066-3.
- MELO, C.E., LIMA, J.D. and SILVA, E.F., 2009. Relationships between water transparency and abundance of Cynodontidae species in the Bananal floodplain, Mato Grosso, Brazil. *Neotropical Ichthyology*, vol. 7, no. 2, pp. 251–256. http://dx.doi.org/10.1590/ S1679-62252009000200017.
- NOVERAS, J., YAMAMOTO, K.C. and FREITAS, C.E.C., 2012. Use of the flooded forest by fish assemblages in lakes of the National Park of Anavilhanas (Amazonas, Brazil). Acta Amazonica, vol. 42, no. 4, pp. 561-566. http://dx.doi.org/10.1590/S0044-59672012000400015.
- OKSANEN, J., BLANCHET, G., FRIENDLY, M., KINDT, R., LEGENDRE, P., MCGLINN, D., MINCHIN, P., O'HARA, R.B., SIMPSON, G., SOLYMOS, P., STEVENS, H., SZOECS, E. and WAGNER, H., 2020 [viewed 20 April 2023]. *vegan: community ecology package. R package version 2.5-7* [online]. Vienna: R Foundation for Statistical Computing. Available from: https://CRAN.R-project. org/package=vegan
- PETSCH, D.K., 2016. Causes and consequences of biotic homogenization in freshwater ecosystems. *International Review* of Hydrobiology, vol. 101, no. 3-4, pp. 113-122. http://dx.doi. org/10.1002/iroh.201601850.
- R CORE TEAM, 2020 [viewed 27 July 2023]. *R: a language and environment for statistical computing* [software]. Vienna: R Foundation for Statistical Computing. Available from: https://www.R-project.org
- REIS, R.E., ALBERT, J.S., DI DARIO, F., MINCARONE, M.M., PETRY, P. and ROCHA, L.A., 2016. Fish biodiversity and conservation in South America. *Journal of Fish Biology*, vol. 89, no. 1, pp. 12–47. http://dx.doi.org/10.1111/jfb.13016. PMid:27312713.
- REIS, R.E., KULLANDER, S.O. and FERRARIS, C.J., 2003. Check list of the freshwater fishes of South and Central America. São Paulo: Edipucrs.
- RÍOS-VILLAMIZAR, E.A., LOPES, A., DA SILVA, M., SANTOS, N.A.S., OLIVEIRA, R., CALAZÃES, R.M., PIEDADE, M.T.F., SCHÖNGART, J., FORSBERG, B.R., WITTMANN, F. and JUNK, W.J., 2022. Water chemistry of rivers and streams from the Jaú and Uatumã basins in central Brazilian Amazon. Sustainable Water Resources Management, vol. 8, no. 4, pp. 117. http://dx.doi.org/10.1007/ s40899-022-00696-z.

- RÖPKE, C.P., AMADIO, S.A., WINEMILLER, K.O. and ZUANON, J., 2015. Seasonal dynamics of the fish assemblage in a floodplain lake at the confluence of the Negro and Amazon Rivers. *Journal of Fish Biology*, vol. 89, no. 1, pp. 194-212. http://dx.doi.org/10.1111/ jfb.12791. PMid:26563716.
- SAINT-PAUL, U., ZUANON, J., CORREA, M.A.V., GARCÍA, M., FABRÉ, N.N., BERGER, U. and JUNK, W.J., 2000. Fish communities in Central Amazonian white and blackwater floodplains. *Environmental Biology of Fishes*, vol. 57, no. 3, pp. 235-250. http://dx.doi.org/10.1023/A:1007699130333.
- SILVA, M.T., PEREIRA, J.O., VIEIRA, L.J.S. and PETRY, A.C., 2013. Hydrological seasonality of the river affecting fish community structure of oxbow lakes: A limnological approach on the Amapá Lake, southwestern Amazon. *Limnologica*, vol. 43, no. 2, pp. 79-90. http://dx.doi.org/10.1016/j.limno.2012.05.002.
- SILVA, P.B., ARANTES, C.C., FREITAS, C.E.C., PETRERE JÚNIOR, M. and RIBEIRO, F.R., 2021. Seasonal hydrology and fish assemblage structure in the floodplain of the lower Amazon River. *Ecology Freshwater Fish*, vol. 30, no. 2, pp. 162-173. http://dx.doi. org/10.1111/eff.12572.
- SIOLI, H., 1984. The Amazon and its main affluents: hydrography, morphology of the river courses, and river types. In: H. SIOLI, ed. The Amazon: limnology and landscape ecology of a mighty tropical river and its basin. Netherlands: Springer, 763 p. http://dx.doi.org/10.1007/978-94-009-6542-3_5.
- SIQUEIRA-SOUZA, F.K., FREITAS, C.E.C., HURD, L.E. and PETRERE JÚNIOR, M., 2016. Amazon floodplain fish diversity at different scales: do time and place really matter? *Hydrobiologia*, vol. 776, no. 1, pp. 99-110. http://dx.doi.org/10.1007/s10750-016-2738-2.
- SIQUEIRA-SOUZA, F.K., HURD, L.E., YAMAMOTO, K.C., SOARES, M.G.M., COOPER, G.J., KAHN, J.R. and FREITAS, C.E.C., 2021. Patterns of pelagic fish diversity in floodplain lakes of whitewater and blackwater drainage systems within the central Amazon River basin of Brazil. *Frontiers in Ecology and Evolution*, vol. 9, pp. 602895. http://dx.doi.org/10.3389/fevo.2021.602895.
- THOMAZ, S.M., BINI, L.M. and BOZELLI, R.L., 2007. Floods increase similarity among aquatic habitats in river-floodplain systems. *Hydrobiologia*, vol. 579, no. 1, pp. 1-13. http://dx.doi.org/10.1007/ s10750-006-0285-y.
- VAN DER SLEEG, P. and ALBERT, J.S., 2017. Field guide to the fishes of the Amazon, Orinoco & Guianas. Princeton: Princeton University Press. http://dx.doi.org/10.2307/j.ctt1qv5r0f.
- VIRGILIO, L.R., RAMALHO, W.P., SUÇUARANA, M.S. and VIEIRA, L.J.S., 2022. Effects of hydrological, environmental and spatial factors on fish diversity and community structure in oxbow lakes from the Amazon floodplain. *Limnologica*, vol. 93, pp. 125954. http://dx.doi.org/10.1016/j.limno.2022.125954.
- YAMAMOTO, K.C., FREITAS, C.E.C., ZUANON, J. and HURD, L.E., 2014. Fish diversity and species composition in small-scale artificial reefs in Amazonian floodplain lakes: refugia for rare species? *Ecological Engineering*, vol. 67, pp. 165-170. http://dx.doi.org/10.1016/j.ecoleng.2014.03.045.

Supplementary Material

Supplementary material accompanies this paper.

Table S1. Values of the environmental variables of the Aracá-Demeni sub-basin during the periods of falling water (F) and rising water (R).

Table S2. Fish species recorded in the sub-basin of the Aracá and Demeni Rivers in the middle Negro River, Amazonas, Brazil. Classification according to Fricke et al. (2020). Code Unique species: (∇) Aracá River, (\bigstar) Confluence region, (\bigstar) Demeni River.

This material is available as part of the online article from https://doi.org/10.1590/1519-6984.274100