Papéis Avulsos de Zoologia Museu de Zoologia da Universidade de São Paulo

Living in a cold tropical mountain: do the microhabitat use and activity pattern change with elevation in the high-Andean lizard *Stenocercus trachycephalus* (Squamata: Tropiduridae)?

Carol Tatiana Chamorro-Vargas^{1,3,4}; Sebastian Perez-Rojas^{1,3,5}; Uber Schalke Rozo Garcia^{1,3,6}; Juan Diego Rodríguez Rodríguez^{1,3,7}; Jherandyne Castillo-Rivera^{2,8} & Miguel Ángel Méndez-Galeano^{3,9}

- ¹ Universidad Nacional de Colombia (UNAL), Facultad de Ciencias, Departamento de Biología. Bogotá, D.C., Colombia.
- Universidad Nacional de Colombia (UNAL), Facultad de Ciencias, Instituto de Ciencias Naturales, Grupo de Investigación de Morfología y Ecología Evolutiva. Bogotá, D.C., Colombia.
- ³ Grupo Estudiantil de Herpetología de la Universidad Nacional de Colombia. Bogotá, D.C., Colombia.
- ⁴ ORCID: http://orcid.org/0000-0003-3972-9061. E-mail: ctchamorrov@unal.edu.co (corresponding author)
- ⁵ ORCID: http://orcid.org/0000-0001-7855-9101. E-mail: seperezr@unal.edu.co
- ⁶ ORCID: http://orcid.org/0000-0002-7777-3314. E-mail: usrozog@unal.edu.co
- ⁷ ORCID: http://orcid.org/0000-0001-9466-0509. E-mail: juadrodriguezrod@unal.edu.co
- 8 ORCID: http://orcid.org/0000-0002-5179-1637. E-mail: jhcastillori@unal.edu.co
- 9 ORCID: http://orcid.org/0000-0002-2391-1144. E-mail: miamendezga@unal.edu.co

Abstract. The high mountain environment is a tough habitat that imposes many challenges to reptiles. As temperature decreases with altitude and has a dramatic variation throughout the day in the tropical mountains, ectotherms must cope with these harsh conditions. We studied the use of microhabitat and activity patterns of Stenocercus trachycephalus in the eastern Andes mountain range of Colombia. Three localities were sampled across the wide altitudinal distribution of this lizard species, in a range from 2,670 to 3,950 m a.s.l. The initial hypothesis was that these natural history traits would change with altitude but instead, we found that they remained roughly consistent, showing the great plasticity of this species. The results support that this lizard is a microhabitat-generalist using principally herb across the gradient, rarely shifting to specific plants or microhabitats such as rocks depending on availability. Regarding the activity pattern, this species was active throughout the day from 8:00 to 16:00 with a similar pattern along the gradient. Nevertheless, some differences were detected across localities. The activity pattern shifted from bimodal in the lower locality to unimodal in the higher ones. As expected, a correlation between temperature and activity patterns was found in one of the study sites. However, this was not the case for the lower and mid-elevation localities, where there was no correlation between these variables. The mid-elevation study site was the most interesting locality as the use of microhabitat relied virtually just on the herb stratum and the activity was constrained to the morning hours. These findings may be the result of the synergic effects of other ecological variables (weather variability, human impact, predation, population structure, or reproductive season). Our study gives the basis for a better understanding of how behavior (microhabitat choice and hours of activity) of ectotherms can help to counter thermal constraints in the neotropics when facing an altitudinal gradient. Further studies should focus on the thermal biology of this species, considering the influence of anthropic impact on these lizards' populations.

Keywords. Altitudinal gradient; Lizard; Ecology; Natural history; Neotropical mountain.

INTRODUCTION

Elevation shapes the ecology of species and populations by determining its habitat temperature, humidity, radiation, pressure, and vegetation (Heatwole, 2009; Buckley *et al.*, 2013; Siliceo-Cantero *et al.*, 2016). For example, the tempera-

ture is typically lower at higher elevations due to increased cloud cover and adiabatic cooling (McCullough & Porter, 1971; Hertz & Huey, 1981; Buckley *et al.*, 2013; Iraeta *et al.*, 2013). Altitudinal thermal changes are particularly important for ectotherms like lizards since they heavily depend on environmental temperature to grant adequate

Pap. Avulsos Zool., 2021; v.61: e20216170

http://doi.org/10.11606/1807-0205/2021.61.70 http://www.revistas.usp.br/paz

http://www.scielo.br/paz Edited by: Julia Klaczko Received: 28/08/2020 Accepted: 31/05/2021 Published: 16/08/2021 ISSN On-Line: 1807-0205 ISSN Printed: 0031-1049 ISNI: 0000-0004-0384-1825



thermal conditions for performance, reproduction, and physiology (Hertz & Huey, 1981; Dunham *et al.,* 1989; Adolph & Porter, 1993).

Tropical mountains are a more stable region than temperate zones (Körner, 2003); however, the altitude difference promotes the existence of diverse ecosystems that may not be optimal for ectothermic animals (Navas, 2002). This is the case of high Andean ecosystems where the environmental temperature is highly fluctuating during the day, and night temperatures can reach 0°C or less (Sarmiento, 1986; Méndez-Galeano & Calderón-Espinosa, 2017). Altitudinal changes can modulate adaptation of ecological traits of species (Hertz & Huey, 1981; Ballinger, 1983; Adolph & Porter, 1993; Fierro-Estrada et al., 2019) or promote the expansion of their physiological tolerance and the scope of thermal plasticity (Van Sluys et al., 2004; Méndez-Galeano et al., 2020). Both hypotheses have been previously tested in different studies demonstrating the importance of evaluating ecological variables in different populations along gradients (Grant & Dunham, 1990; Adolph & Porter, 1993; Vitt et al., 2007; Fierro-Estrada et al., 2019; Gilbert & Miles, 2019).

Lizards adopt different thermoregulatory strategies to deal with these Andean harsh conditions and to reach optimal or nearly optimal temperatures such as choosing microhabitats with adequate thermal qualities (Berk & Heath, 1975; Hertz & Huey, 1981; Bauwens et al., 1996) or shifting their activity period (Hertz, 1992; Adolph & Porter, 1993). However, the existence of spatio-temporal ecological gradients limits the distribution of species depending on their capacity to adjust physiologically to the environment (Parsons, 1990). Therefore, it is harder for reptiles to colonize harsh thermic environments.

As a result, it is intriguing to study how populations at different altitudes of the Andean mountains face these ecological challenges. In addition to thermoregulatory advantages, various microhabitats supply other resources like preys, shelter, mating sites, oviposition sites, and general conditions that allow populations to persist on a specific location (Lott, 1991; Hodder et al., 1998; Smith & Ballinger, 2001; Van Sluys et al., 2004). Understanding the role of microhabitat use in lizard's ecology allows to assess the potential impacts of environmental changes and to suggest conservation measures (Smith & Ballinger, 2001). As resources are not equally available for lizards to exploit, time and energy budget become relevant factors as activity patterns may enhance or constrain the use of resources, and therefore alter population or community dynamics (Lima & Dill, 1990; Morgan, 2004). If activity periods are restricted to a few hours of the day and lizards do not have enough time for daily activities, a population's survivability could be at risk (Smith & Ballinger, 2001; Sinervo et al., 2010; Andrango et al., 2016).

The genus *Stenocercus* comprises species widely distributed in South America occurring from sea level up to 4,000 m a.s.l. and occupying a wide variety of habitats (Torres-Carvajal, 2007, 2009). *Stenocercus trachycephalus* is an endemic species of the Eastern Colombian Andes mountain range, distributed between 1,749 and

3,800 m a.s.l. It inhabits transitional areas between cloud forests and páramos, boundaries of native forests and forest plantations (Rodríguez-Barbosa *et al.*, 2017). One of the main concerns about this lizard is that the anthropogenic activities on Andean ecosystems have driven to changes in land cover over the years (Armenteras *et al.*, 2017; Rodríguez-Barbosa *et al.*, 2017). This leads to habitat loss and fragmentation of ecosystems which has proved to have negative impacts on the populations of this lizard (Moreno-Arias *et al.*, 2010).

Given the wide altitudinal range of this species and the variable abiotic conditions that provide the Andes in the tropics, our objective was: to describe the use of microhabitat and activity pattern of *S. trachycephalus* on three localities of different altitude in the eastern Andes mountain range. Then evaluate the effect of the altitudinal gradient (1,280 meters) over these two natural history traits. Additionally, we assess the relation between environmental temperature (that has variation along the gradient) and activity patterns. We expected that altitude would progressively modify these natural history traits.

MATERIAL AND METHODS

Study area

Fieldwork was carried out on the western flank of eastern Andes mountain range of Colombia along an altitude gradient between 2,670-3,950 m a.s.l. at three distinct locations in Cundinamarca, Boyacá, and Santander departments. Our choice of localities was determined by the difference in altitude among them, ease of access to each place, and different vegetation formations given by elevational changes (Fig. 1):

- (1) The Santuario de Flora y Fauna Guanentá Alto Rio Fonce (Guanentá), a National Natural Park protected area of Colombia and its buffer area, located between Boyacá and Santander departments [05°58'39.90"N, 73°05′02.22″W]. The rainy season occurs from April to June from September to December with a precipitation of 1,216 mm and a mean temperature of 7.02°C (IDEAM, 2017). The dry season occurs from January to February, and from July to August with annual precipitation of 213 mm and a mean temperature of 6,73°C (IDEAM, 2017). We surveyed during September 2018 and February and April 2019, between 3,700-3,950 m a.s.l. This location presents abrupt topography with high mountains and valleys, several lakes, swamps, and streams. The surveyed habitat was a páramo ecosystem, around open high-Andean grasslands with several shrub patches and rocky outcrops. The main vegetation consisted of grasses (Calamagrostis sp.) and several species of Espeletia spp. (Asteraceae) along with a high diversity of plants in both herbaceous and shrub stratum.
- (2) Las Moyas páramo is at the east of Bogotá [04°39'22.26"N, 74°01'33.72"W]. The rainy season

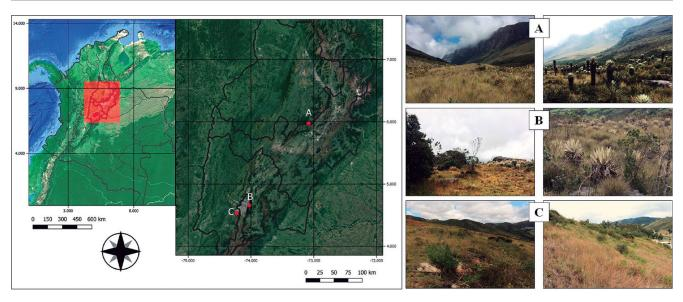


Figure 1. Study locations in the Andes eastern mountain range. (A) Guanentá, 3,750-3,950 m; (B) Las Moyas Páramo, 3,200 m; (C) La Chacua, 2,670 m.

happens from April to May and from October to November with precipitation of 444 mm and a mean temperature of 8.5°C (IDEAM, 2017). The dry season is in January and February and from July to August with precipitation of 256 mm and a mean temperature of 8.3°C (IDEAM, 2017). We surveyed in August 2018 at 3,270 m a.s.l. (average). Las Moyas presents natural páramo vegetation with anthropic degradation. The habitat is diverse and heterogeneous like most páramos but with some introduced vegetation (Pinus sp.). It consisted of high-Andean grasslands and shrublands with big rocky outcrops. The herbaceous stratum was mainly composed of Calamagrostis sp. (Poaceae) and several Puya spp. (Bromeliaceae). The shrub stratum consists of Arcytophyllum sp. (Rubiaceae), Hypericum spp. (Hypericaceae), Espeletia sp. and several other species of Asteraceae, Melastomataceae, and Ericaceae.

(3) La Chacua is in Soacha municipality of Cundinamarca department, at the south of Bogotá D.C., [04°31′55.02″N, 74°13′42.48″W]. The rainy season occurs from April to May and from October to November with a precipitation of 376 mm and a mean temperature of 9.15°C (IDEAM, 2017). The dry season occurs from January to February, and from July to August with a precipitation of 778 mm and a mean temperature of 11.60°C (IDEAM, 2017). We surveyed from May to June (when the dry season started) 2014 at 2,670 m a.s.l. This study site had soft hills with open habitats, having mostly herbaceous vegetation, mainly Cenchrus clandestinum (Chiov.) Morrone, Calamagrostis sp (Poaceae), small rocky outcrops, and human-made rock walls. Most of the vegetation is a product of disturbances by anthropic activities. However, some natural vegetation represented in several isolated shrub patches is still present in the zone which consists mostly of Asteraceae, Ericaceae spp., Monnina sp. (Polygalaceae), Dodonaea sp. (Sapindaceae) and Miconia spp. (Melastomataceae).

Data collection

We conducted sampling using visual encounter surveys (VES) (Heyer *et al.*, 1994; Angulo *et al.*, 2006). Surveys took place during the day from 8:00 to 16:00 and we did 146 hours/researcher per surveyed locality. The surveys consisted of searching carefully all microhabitats occupied by the species in the páramo grasslands.

For the lizards observed or captured, we recorded date, hour, GPS coordinates (with GARMIN GPS eTrex 10), and microhabitat type: ground, rock, shrub (> 1 m) and herb (< 1 m), based on páramo vegetation structure (Lozano-Contreras & Schnetter, 1976; Rangel-Ch. et al., 1997). A handling permit only was required for the work at Guanentá, it was granted by the Ministerio de Ambiente y Desarrollo Sostenible by Resolution No. 205 of December 21 of 2018.

For the estimation of environmental temperature there are two approaches usually used, dataloggers (Monasterio et al., 2009; Méndez-Galeano & Calderón-Espinosa, 2017) and weather station data (Fischer & Lindenmayer, 2005; Iraeta et al., 2006; Pincheira-Donoso et al., 2007). We used the second as it is a common approach in ecological studies along environmental gradients (Graae et al., 2012). Although it has some limitations due to the potential difference between the station and the microsite of study due to altitude, wind, and slope (Graae et al., 2012; Suggitt et al., 2017; Bütikofer et al., 2020), we considered the most optimal station to get the smaller possible difference (Table 1). Additionally, for La Chacua station that had a 130 m altitude difference with the study site we adjusted weather station data to the elevation equivalent using a rate of -0.55°C/100 m based in extensive analysis of global climate records (Körner, 2007; Graae et al., 2012; Yan et al., 2020). As extreme operative temperatures are better descriptors of the thermal environment than mean temperatures (Camacho et al., 2015), we used for our analysis the mean and standard deviation of temperature data, to account for the extreme temperatures and central tendency measures.

Table 1. Weather stations of reference for each locality. Supplementary data in Appendix I.

Locality	Station	Coordinates	Altitude	Distance	Frequency
Guanentá	Lagunas Encantadas	05°58′07.1″N, 73°05′07.5″W	3,850	1.5 km	Half hour to Hour
Las Moyas	Cerro Los Cazadores	04°39′57.7″N, 74°01′43.1″W	3,180	1.0 km	Minute
La Chacua	Colegio Sierra Morena	04°34′28.7″N, 74°10′12.2″W	2,800	8.0 km	Minute

The weather stations used were: Instituto Distrital de Riesgos y Cambio Climático (IDIGER, 2020) for La Chacua and Las Moyas, and Parques Nacionales Naturales de Colombia (PNN) for Guanentá. We gathered the temperature data for the days we sampled in each locality, during the interval of fieldwork. We then averaged temperatures for the IDIGER station to get half-hour data for each station on the sampled days. PNN data was already in half-hour averages of temperature. Each station is listed in Table 1, and the data used is available in Appendix I (Table S1-S3).

Statistical analyses

A Pearson's chi-square test was used to assess whether there was differential use of microhabitat between locations. To establish if one microhabitat was used more than others, a Chi-squared test for given probabilities was used for data on each site.

To estimate activity patterns, density curves were used to avoid biases that might appear choosing hour intervals (Ávila-Nájera et al., 2016; Hernández Hernández et al., 2018). This approach is often used to describe activity patterns in mammals, and it allows to analyze data as circular probabilities (Oliveira-Santos et al., 2013; Oberosler et al., 2017). We used the Multimode R package to test for modality (Ameijeiras-Alonso et al., 2019). Besides, a Chi-squared test for given probabilities was used to evaluate if there was a preference for the morning vs the afternoon in each locality. Since activity patterns data did not follow a Von Mises normal distribution (Watson's U^2 test: p < 0.05), the Rao's test was applied to assess uniformity, and the Watson-Wheeler test was performed to address differences in activity patterns across locations. Also, overlap coefficients were calculated for each paired-locality comparison.

For environmental temperatures, the Levene's test addressed differences in the temperatures among days for each site (taking every hour temperature average). For each locality, a normality (Shapiro-Wilks) test was performed for the environmental temperatures and lizard's activity (taken as hour probability values of Kernell density curves). Then, Pearson's or Spearman's correlation tests were performed to assess the correlation between environmental temperature and lizard's activity for each locality. As weather station data might differ from the real temperature of the microhabitat (Graae *et al.*, 2012) of the lizard, we did not expect a perfect match with this variable.

The same tests were performed to assess differences between the rainy and the dry seasons in La Chacua and Guanentá. Pearson's Chi squared was applied to test if the use of microhabitat was different between seasons. Fisher's exact test was used when data did not meet the assumptions for the Chi-squared test. Rao's test was used to assess for uniformity in circular data in both seasons, and the Watson-Wheeler test was applied to evaluate differences in activity patterns given by seasonality. This was made to test if seasons were influencing our studied variables and whether the localities could be compared. Most of the statistical tests were performed with R-Studio 3.6 (RStudio Team, 2018), except for the Watson-Wheeler test performed in PAST 4.0 (Hammer, 2001).

RESULTS

Neither the use of microhabitat nor the activity pattern changed due to seasonality for La Chacua and Guanentá (see below). In other words, these ecological traits stayed consistent through the seasons in these two localities. For this reason, we could compare the results for the three sampled localities, even though Las Moyas was not sampled during the rainy season.

Use of microhabitat

A total of 111 individuals of S. trachycephalus were observed across the three study sites. The abundance was higher at Guanentá (n = 44) and La Chacua (n = 40), and lower at Las Moyas (n = 27). Among all microhabitats available, S. trachycephalus was found mainly in herb (n = 69, 62.16%), followed by bare ground (n = 28, 25.22%), and rocks (n = 10, 9.0%), being shrubs the least frequently used microhabitat (n = 2, 1.8%). There was a statistical difference on the use of microhabitat through localities (Pearson's Chi-squared test: $X^2 = 25.612$, df = 6, P < 0.001). A significant association was detected between the herb microhabitat and lizard's abundance along all three locations (Chi-squared test for given probabilities: Guanentá: $X^2 = 34.116$, df = 3, P < 0.001; Las Moyas: $X^2 = 66.185$, df = 3, P < 0.001; La Chacua: $X^2 = 18.6$, df = 3, P < 0.001; Fig. 2).

Variation in microhabitat use among the study sites is shown in Fig. 2. Lizards used exclusively herb, and avoided almost all the other microhabitats in Las Moyas, even though they were available. For the herbaceous stratum in this locality, the lizards were found in *Calamagrostis* sp. (n = 17, 63%) and *Puya* sp. (n = 8, 29.6%), both resources were abundant in this study site (*pers. obs.*). At La Chacua and Guanentá there were *Puya* spp. and other similar bromeliads, but any *S. trachycephalus* was recorded using the leaves of those plants. Besides herb, rock and ground were also often used in La Chacua (Fig. 2). On the other hand, in Guanentá the species showed a broader use of microhabitat being recorded in all types, with a higher abundance of lizards in herb and ground (Fig. 2). No differences were found for this variable between seasons in

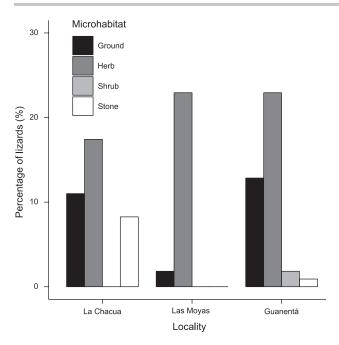


Figure 2. Frequency of individuals of *Stenocercus trachycephalus* on each microhabitat by locality.

Guanentá (Pearson's Chi-squared test: $X^2 = 4.1829$, df = 3, P > 0.05) or in La Chacua (Fisher's exact test: P > 0.05).

Activity pattens

Regarding the activity pattern, *S. trachycephalus* was active throughout the day from 8:00 to 16:00 h with a similar pattern along the gradient. Support was found for unimodal activity pattern in Guanentá (Excess mass = 0.09706, p = 0.342) and Las Moyas (Excess mass = 0.12606, p = 0.21); in contrast, la Chacua had a bimodal activity pattern (Excess mass = 0.18537, p < 2.2e-16). The peaks of activity were at: 11:39 on Guanentá, 10:26 on Moyas, and 11:28 and 14:07 on La Chacua (Fig. 3). There was not a preference for the morning or the afternoon in most of the study sites (Chi-squared test for given probabilities, La Chacua: $X^2 = 1.6$, df = 1, P > 0.05, Guanentá: $X^2 = 1.6$, df = 1, P > 0.05), except for Las Moyas in the morning (Chi-squared test for given probabilities

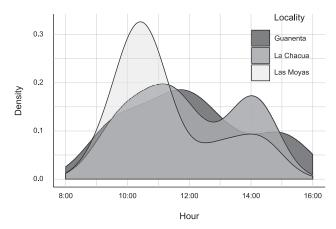


Figure 3. Activity patterns density curve along the three localities. Guanentá in dark gray, Las Moyas in light gray and La Chacua in gray.

 $\chi^2 = 6.2593$, df = 1, P < 0.05; Fig. 3). Different probabilities of encounter for the lizards were obtained along the day across study sites. In particular, the activity started earlier in Las Moyas and ended later in the afternoon in Guanentá (Fig. 3). Rao's test rejected uniformity for each locality ($U_{La Chacua} = 271.3$, p < 0.05; $U_{Las Moyas} = 261.6$, p < 0.05; $U_{Guanent\acute{a}} = 251.4$; p < 0.05), and for seasonal data for Chacua ($U_{Dry} = 267.4$, p < 0.05; $U_{Rainy} = 263$, p < 0.05) and Guanentá ($U_{Dry} = 257.2$, p < 0.05; $U_{Rainy} = 262.5$, p < 0.05). Activity patterns remained seasonally constant in both La Chacua (W = 1.114, p = 0.57) and Guanenta (W = 0.355, p = 0.84). Additionally, the activity patterns of S. trachycephalus did not varied between Guanentá and La Chacua (W = 0.136, p = 0.935). Nor between Guanentá and Las Moyas (but presents a considerable marginal significance: W = 5.775, p = 0.056). Yet it differed from Las Moyas and La Chacua (W = 6.359, p = 0.04). This agrees with overlap coefficients (La Chacua-Las Moyas = 78.6; La Chacua-Guanenta: 91.6; Las Moyas-Guanenta: 79.9).

There was disparity regarding the environmental temperature variation among localities as Levene's test showed differences in the variance of the sampled day temperatures at each site: $\sigma^2_{La\ Chacua} = 1.099$, $\sigma^2_{Las\,Moyas} = 4.736$, and $\sigma^2_{Guanent\acute{a}} = 4.442$, (F [$_{2\cdot235}$] = 14.794, P < 0.001). Nevertheless, variance was significantly different only between La Chacua and Las Moyas $(F[_{1140}] = 30.326, P < 0.001, Appendix II: Fig. S1, S2)$ and between La Chacua and Guanenta (F [1,158] = 24.548, P < 0.001, Appendix II: Fig. S1, S3), but not between Las Moyas and Guanentá (F $[_{1\cdot172}]$ = 0.2524, P = 0.616, Appendix II: Fig. S2, S3). This means that temperature fluctuates more through the day at higher altitudes (Appendix II: Fig. S2, S3). Furthermore, lower mean day temperatures were found at higher altitudes, (La Chacua $= 18.07 \pm 1.04$ °C, Las Moyas $= 11.49 \pm 2.17$ °C, and Guanenta = 10.96 ± 2.10 °C) (Appendix I: Table S1-S3). Additionally, we found significant positive correlations between environmental temperatures and probability of detecting lizards at Guanentá ($R^2 = 0.723$, P < 0.001) but no correlation was found for Las Moyas (rho = 0.254, P = 0.322) neither for La Chacua ($R^2 = 0.515$, P = 0.07).

DISCUSSION

Environmental factors and their variation on an altitudinal gradient can have deep consequences over lizards' ecological traits (Hertz & Huey, 1981; Smith & Ballinger, 2001; Gilbert & Miles, 2019). There are few studies that assess this potential variability on lizards in the Neotropics. Here we supply new information on how the use of microhabitat and activity patterns are influenced by a 1,280 m altitudinal gradient. Contrary to expected, there were no conspicuous differences in the use of microhabitat and activity patterns along this altitudinal gradient.

Our results support that herb was the most used microhabitat by *Stenocercus trachycephalus* across the altitudinal gradient. Therefore, it must supply thermal or ecological advantages over other microhabitats also available at different elevations (Adolph, 1990; Peñalver-

Alcázar et al., 2016; Ortega et al., 2019). In general, areas with open vegetation like grasses supply sunny patches that increases the availability of thermally heterogeneous microhabitats that can be used for thermoregulation (Scheffers et al., 2017; Guerra-Correa et al., 2020). Besides, studies on the composition of arthropod fauna in the lower vegetation strata of high-Andean ecosystems match the stomach contents found in *S. trachycephalus* (Rodríguez-Barbosa et al., 2017), indicating that herb and bare ground offer suitable resources for foraging. In this sense, this single microhabitat offers several useful resources for this species. Although, lizard's abundance for this microhabitat was consistent, most of the differences observed along the gradient can be explained by the conditions of the locality rather than altitude.

On the other hand, the higher abundance of the lizards in herb at Las Moyas may be linked to records of S. trachycephalus using medium-sized Puya sp. rosettes. In these bromeliads there are spinose-serrate margins on the leaves, and some authors have suggested that this kind of vegetation may be useful as a refuge for the species (Rodríguez-Barbosa et al., 2017). In addition, the increasing loss of natural habitat due to urbanization near Las Moyas may be favoring the loss of refuges and increased predation rates in this peri-urban area (Anderson & Burgin, 2008). Moreover, domestic animals are also pushing these lizards to use rosettes more often to avoid predation or injuries considering the increasing presence of these animals (Loss & Marra, 2017; Woinarski et al., 2018). In fact, we recorded several S. trachycephalus with a regenerated tail, indicating predation events. The threats over Andean mountain environments (Alarcon & Pabón, 2013; Rodríguez Eraso et al., 2013; Correa-Ayram et al., 2020) highlight the need of addressing the anthropic effect and apply conservation actions to maintain refuges and thermoregulation sites for these lizards, enabling populations to persist (Moreno-Arias et al., 2010).

Despite herb stratum's overall association, localities supplied heterogeneous microhabitats for lizards such as several rocks, shrubs, and bare ground. In both Guanentá and Las Moyas, there were small to big rocky outcrops that were rarely used. In contrast, in La Chacua there was an artificial rock wall where most of the lizards using rocks were found. This observation is interesting as the anthropic transformation of the habitat has been linked with a reduction in the abundance of this species (Moreno-Arias et al., 2010; Cortés-Suárez, 2011). As La Chacua had a similar number of observations to Guanentá (the protected area), we propose that these stone structures have helped to mitigate the loss of natural habitat providing shelter and thermoregulation sites, differing in this way from other natural rock microhabitats (Avery, 1978; Van Sluys et al., 2004; Ribeiro et al., 2009). This finding reveals the importance of maintaining heterogenous microhabitats as S. trachycephalus takes advantage of conditions given by microhabitat and resource availability.

According to several studies in the natural history of tropidurid lizards, there are species with a restrained microhabitat use (specialist) and species with a varied use of microhabitats (generalist) (Van Sluys et al., 2004; Ribeiro et al., 2009; Daza & Castillo, 2011). For generalist Tropidurus, the use of microhabitat shifts towards the most abundant microhabitat available, although a wide variety of microhabitats is present along its environment (Van Sluys et al., 2004; Ribeiro et al., 2009). Daza & Castillo (2011) observed Stenocercus santander, a lizard distributed close to our focal species, using open ecosystems where rocks and soil microhabitat were preferred. By contrast S. trachycephalus used mostly herbaceous vegetation and rarely other microhabitats. As we recorded this lizard using several microhabitats along its distribution, we consider that it is a microhabitat-generalist. Given the high diversity on the ecology of tropidurids, further studies on other species that occupy broad ecological gradients will allow to identify patterns in the responses in this family and genus.

Regarding the overall activity pattern of Stenocercus trachycephalus, the lizards were active throughout most of the daylight period, with higher activity in the morning. This pattern was roughly consistent through the altitudinal gradient; hence, we rejected our hypothesis. A similar activity during the day is common among other tropidurids (Van Sluys et al., 2004) that present a single peak (Vitt et al., 1997; Ribeiro et al., 2009). In Tropidurus such as T. torquatus, T. itambere and T. oreadicus, it have been reported a similar activity pattern, but only during the rainy season (Faria & Araujo, 2004; Ribeiro et al., 2009; Velasquez & Gonzalez, 2010). Instead, S. santander is also active during the day but it has a more consistent activity from 7:30-15:30 (Daza & Castillo, 2011). There are not previous studies showing the differences in activity patterns along an altitudinal gradient in any tropidurid species.

The higher activity in the morning was especially pronounced in Las Moyas, where activity started earlier. In general, lizards are cool after night in the early morning and as they emerge from their refuges, they use the sun to warm up (Paulissen, 2001; Ibargüengoytía, 2005; Vidal et al., 2010). This is especially important in high-Andean ecosystems as the environment presents temperatures close to 0°C during the night across all the year (Sarmiento, 1986; Navas, 2002). The higher activity early in the morning at Las Moyas must be a consequence of the strong effect of a continuous cloud cover observed only in this locality (pers. obs.), that decreases the incidence of solar radiation leading to less opportunities for thermoregulation (Howland et al., 1990; Vitt, 1991; Perez-Mellado & de la Riva, 1993; Vitt & Zani, 1996; Vitt et al., 1997; Rangel-Ch., 2000). Moreover, the cold and fluctuating temperatures presented at this locality constrain the activity during the day (Fig. 3.; Appendix I: Table S2; Appendix II: Fig. S2) (Hertz, 1981; Hertz & Huey, 1981; Méndez-Galeano & Calderon-Espinosa, 2017). Therefore, to avoid losing opportunities to reproduce or forage, lizards need to optimize their time investing their activity in the morning, especially at this locality.

On the other hand, there was a unimodal activity pattern at higher elevations (Las Moyas and Guanentá) and a bimodal one in the lower elevation (La Chacua). A bimodal activity pattern has been associated with higher midday temperatures in the lower altitudes of some species (Appendix II: Fig. S1) (Huey et al., 1977; Marquet et al., 1989; Zamora-Camacho et al., 2013). This pattern is also expected in high-mountain species such as *S. guentheri* where lizards may find temperatures over the maximum critical temperatures across their habitat (Guerra-Correa et al., 2020). Thus, it is not a surprise that a bimodal activity pattern was found at La Chacua, which had a higher mean and midday temperatures (Appendix I: Table S1).

Despite the mentioned variation of the activity peaks along the altitudinal gradient, we could not detect differences in activity patterns between Chacua and Guanentá. This is explained by the fact that activity patterns resembled in all localities, as the overlap coefficients proves. Therefore, it can be said that activity patterns of S. trachycephalus are similar along the altitudinal gradient with few changes caused by the specific characteristics of each site. This supports that lizards have their capabilities to counter thermal constraints along the gradient (Bauwens et al., 1996; Gilbert & Miles, 2019). In contrast to our results, other lizards like Psammodromus algirus do present pronounce differences on its activity pattern along an altitudinal gradient (Zamora-Camacho et al., 2013). However, we observed differences in the activity pattern between Las Moyas and La Chacua and a marginal difference between Las Moyas and Guanentá, explained by the particular weather conditions observed for Las Moyas.

We did not find a correlation between temperature and probability of encounter of the lizards at Las Moyas and La Chacua. Thermoregulatory behaviors might explain this as microhabitat selection (herb) that allow individuals to compensate the particular thermal regime of Las Moyas (Appendix II: Fig. S2 (Bauwens et al., 1996; Fierro-Estrada et al., 2019), which also explains the absence of these lizards on rocks and ground at this locality, and the use of Puya sp. rosette plants in addition to its use as a refuge (Guerra-Correa et al., 2020). Several other ecological factors might explain the lack of association of activity patterns with temperature in this locality. For example, exposition to predator cues (Downes, 2001), reproductive season (Ribeiro et al., 2009), sex proportion in a population (Vidal et al., 2010) or the activity schedule of their prey (Huey, 1974; Díaz & Cabezas-Díaz, 2004). Finally, as we explained before we did not except perfect match between weather station temperatures and microsite temperatures, so this result can be linked to this fact (Suggitt et al., 2017).

CONCLUSION

We studied two natural history traits of *S. trachycephalus* across a 1,280 m elevation gradient, as it shapes multiple ecological variables of this lizard's habitats. We expected that microhabitat use and activity patterns changed among the studied sites due to differences in altitude. However, our study proved that the use of microhabitat and activity pattern of *S. trachycephalus* was rather similar along the altitudinal gradient, so we

rejected our hypothesis. We conclude that *S. trachycephalus* is a microhabitat generalist lizard influenced by resource availability, principally using herb stratum in all the study sites. The use of microhabitat and activity patterns may shift depending on specific conditions of each site, for example, availability of *Puya rosettes*, human-made rock walls, anthropic disturbance or a combined effect of low temperatures and cloud cover. On the other hand, this lizard's activity patterns ranged from 8:00 to 16:00 with higher activity in the morning hours. Some differences along the gradient were found such as changes from bimodal to unimodal pattern as altitude increased. This plasticity helps them to face thermal and ecological constraints that come with an environmental gradient.

We highlight the importance of studying high-mountain lizards, as they are interesting models and ecological information about them is scarce, especially in the Neotropics. Further studies should focus on understanding the thermal biology of this lizard. Besides, Las Moyas is an interesting locality for further studies as the microhabitat use and activity pattern were more constrained. It was also the locality with the lowest abundance of lizards. Finally, the anthropic impact and its relationship to populations dynamics should be considered in future works.

ACKNOWLEDGMENTS

We want to thank F. Muñoz, C. Palacios and M. Naranjo employees of Parques Nacionales Naturales de Colombia for the access and logistic support during fieldwork at the SFF Guanentá Alto Río Fonce under the Resolution Nº 205 of December 21 of 2018, to M.L. Calderón-Espinosa for her guidance, to A. Arias, N. Falcón, J. Poveda, P. Martínez and the Grupo Estudiantil de Herpetología de la Universidad Nacional de Colombia (Herpetos UN) for helping with the data collection, fieldwork and other stages of the project. C. Yara for helping with activity patterns analysis and we also thank all the colleagues that help us with comments and suggestions on earlier versions of the manuscript. V. Martinez and A. Desharnais for reviewing the English of the manuscript.

AUTHORS' CONTRIBUTIONS

All the authors actively participated in the design, fieldwork, analysis and writing of the manuscript for this study.

FUNDING INFORMATION

We want to thank the Programa de Gestión de Proyectos (PGP) – Dirección de Bienestar Universitario and Facultad de Ciencias of the Universidad Nacional de Colombia, who financed fieldwork at the Santuario de Fauna y Flora Guanentá Alto Río Fonce and Chacua.

REFERENCES

- Adolph, S.C. 1990. Influence of behavioral thermoregulation on microhabitat use by two Sceloporus Lizards. *Ecology*, 71(1): 315-327.
- Adolph, S.C. & Porter, W.P. 1993. Temperature, activity, and lizard life histories. *The American Naturalist*, 142(2): 273-295.
- Alarcon, J.C. & Pabón, J.D. 2013. El cambio climático y la distribución espacial de las formaciones vegetales en Colombia. *Colombia Forestal*, 16(2)
- Ameijeiras-Alonso, J.; Crujeiras, R. & Rodríguez-Casal, A. 2019. Mode testing, critical bandwidth and excess mass. *TEST*, 28(3): 900-919.
- Anderson, L. & Burgin, S. 2008. Patterns of bird predation on reptiles in small woodland remnant edges in peri-urban north-western Sydney, Australia. *Landscape Ecology*, 23(9): 1039-1047.
- Andrango, M.B.; Sette, C. & Torres-Carvajal, O. 2016. Short-term predicted extinction of Andean populations of the lizard Stenocercus guentheri (Iguanidae: Tropidurinae). *Journal of Thermal Biology*, 62: 30-36.
- Angulo, A.; Rueda-Almonacid, J.V.; Rodríguez-Mahecha, J.V. & Marca, E. La. 2006. *Técnicas de inventario y monitoreo para los anfibios de la región tropical andina*. Bogotá D.C., *Conservacion Internacional*, Panamericana Formas e Impresos S.A. (*Serie Manuales de Campo* № 2).
- Armenteras, D.; Espelta, J.M.; Rodríguez, N. & Retana, J. 2017. Deforestation dynamics and drivers in different forest types in Latin America: Three decades of studies (1980-2010). Global Environmental Change, 46: 139-147.
- Avery, R.A. 1978. Activity patterns, thermoregulation and food consumption in two sympatric lizard species (Podarcis muralis and P. sicula) from Central Italy *Journal of Animal Ecology*, Vol. 47(1): 143-158.
- Ávila-Nájera, D.M.; Chávez, C.; Lazcano-Barrero, M.A.; Mendoza, G.D. & Perez-Elizalde, S. 2016. Traslape en patrones de actividad entre grandes felinos y sus principales presas en el norte de Quintana Roo, México. *Therya*, 7(3): 439-448.
- Ballinger, R.E. 1983. Life history variation. *In:* Huey, R.; Pianka, E.R. & Schoener, T. (Eds.). Lizard ecology: studies of a model organism. *Harvard University Press*.
- Bauwens, D.; Hertz, P. & Castilla, A. 1996. Thermoregulation in a Lacertid Lizard: the relative contributions of distinct behavioral mechanisms. *Ecology*, 77(6): 1818-1830.
- Berk, M.L. & Heath, J.E. 1975. An analysis of behavioral thermoregulation in the lizard, Dipsosaurus dorsalis. *Journal of Thermal Biology*, 1: 15-22.
- Buckley, L.B.; Miller, E.F. & Kingsolver, J.G. 2013. Ectotherm thermal stress and specialization across altitude and latitude. *Integrative and Comparative Biology*, 53(4): 571-581.
- Bütikofer, L.; Anderson, K.; Bebber, D.P.; Bennie, J.J.; Early, R.I. & Maclean, I.M.D. 2020. The problem of scale in predicting biological responses to climate. *Global Change Biology*, 26(12): 6657-6666.
- Camacho, A.; Trefaut Rodrigues, M. & Navas, C. 2015. Extreme operative temperatures are better descriptors of the thermal environment than mean temperatures. *Journal of Thermal Biology*, 49-50: 106-111.
- Correa-Ayram, C.A.; Etter, A.; Díaz-Timoté, J.; Rodríguez Buriticá, S.; Ramírez, W. & Corzo, G. 2020. Spatiotemporal evaluation of the human footprint in Colombia: Four decades of anthropic impact in highly biodiverse ecosystems. *Ecological Indicators*, 117: 106630.
- Cortés-Suárez, J.E. 2011. Stenocercus trachycephalus Duméril, 1851 (Squamata: Sauria: Tropiduridae) in a disturbed area in Villa de Leyva, Boyacá. Herpetology Notes, 4: 391-393.
- Daza, E.P. & Castillo, R.M. 2011. Aspectos de la ecología de Stenocercus santander en un Bosque Húmedo Montano Bajo de los Andes Orientales de Colombia. *Herpetotropicos*, 6: 17-24.
- Díaz, J.A. & Cabezas-Díaz, S. 2004. Seasonal variation in the contribution of different behavioural mechanisms to lizard thermoregulation. *Functional Ecology*, 18(6): 867-875.

- Downes, S. 2001. Trading heat and food for safety: Costs of predator avoidance in a lizard. *Ecology*, 82(10): 2870-2881.
- Dunham, A.E.; Grant, B.W. & Overall, K.L. 1989. Interfaces between biophysical and physiological ecology and the population ecology of terrestrial vertebrate ectotherms. *Physiological Zoology*, 62(2): 335-355.
- Faria, R.G. & Araujo, A.F.B. 2004. Sintopy of two Tropidurus lizard species (Squamata: Tropiduridae) in a rocky Cerrado habitat in central Brazil. *Brazilian Journal of Biology*, 64(4): 775-786.
- Fierro-Estrada, N.; González González, Y.G.; Miles, D.B.; Gómez, M.M.; García, A.; Salgado-Ugarte, I.H. & De La Cruz, F.R.M. 2019. Thermoregulation of the lizard Barisia imbricata at altitudinal extremes. *Amphibia Reptilia*, 40(3): 349-360.
- Fischer, J. & Lindenmayer, D.B. 2005. The sensitivity of lizards to elevation: A case study from south-eastern Australia. *Diversity and Distributions*, 11(3): 225-233.
- Gilbert, A.L. & Miles, D.B. 2019. Spatiotemporal variation in thermal niches suggests lability rather than conservatism of thermal physiology along an environmental gradient. *Biological Journal of the Linnean Society*, 128(2): 263-277.
- Graae, B.J.; De Frenne, P.; Kolb, A.; Brunet, J.; Chabrerie, O.; Verheyen, K.; Pepin, N.; Heinken, T.; Zobel, M.; Shevtsova, A.; Nijs, I. & Milbau, A. 2012. On the use of weather data in ecological studies along altitudinal and latitudinal gradients. *Oikos*, 121: 3-19.
- Grant, B.W. & Dunham, A.E. 1990. Elevational covariation in environmental constraints and life histories of the desert lizard Sceloporus merriami. *Ecology*, 71(5): 1765-1776.
- Guerra-Correa, E.S.; Merino-Viteri, A.; Andrango, M.B. & Torres-Carvajal, O. 2020. Thermal biology of two tropical lizards from the Ecuadorian Andes and their vulnerability to climate change. PLoS ONE, 15: 1-12.
- Hammer, Ø.; Harper, D. & Ryan, P. 2001. PAST: Paleontological statistics software package for education and data analysis. *Palaeontologia Electronica*, 4: 1-9.
- Heatwole, H. 2009. Grand Challenges in organismal biology. *Integrative and Comparative Biology*, 49(1): 6.
- Hernández Hernández, J.C.; Chávez, C. & List, R. 2018. Diversidad y patrones de actividad de mamíferos medianos y grandes en la Reserva de la Biosfera La Encrucijada, Chiapas, México. Revista de Biología Tropical, 66(2): 634-646.
- Hertz, P.E. 1981. Adaptation to altitude in two West Indian anoles (Reptilia: Iguanidae): field thermal biology and physiological ecology. *Journal of Zoology*, 195: 25-37.
- Hertz, P.E. 1992. Evaluating thermal resource partitioning, by sympatric lizards anolis cooki and a cristatellus. A field test using null hypotheses. *Oecologia*, 90(1): 127-136.
- Hertz, P.E. & Huey, B. 1981. Compensation for altitudinal changes in the thermal environment by some anolis lizards on hispaniola. *Ecology*, 62(3): 515-521.
- Heyer, W.R.; Donnelly, M.A.; McDiarmid, R.W.; Hayek, L.A.C. & Foster, M.S. 1994. Measuring and monitoring biological diversity standard methods for Amphibians. Washington DC, The Smithsonian Institution.
- Hodder, K.H.; Kenward, R.E.; Walls, S.S. & Clarke, R.T. 1998. Estimating core ranges: a comparison of techniques using the common buzzard (Buteo buteo). *Journal of Raptor Research*, 32: 82-89.
- Howland, J.M.; Vitt, L.J. & Lopez, P.T. 1990. Life on the edge: the ecology and life history of the tropidurine iguanid lizard Uranoscodon superciliosum. *Canadian Journal of Zoology*, 68(7): 1366-1373.
- Huey, R.B. 1974. Behavioral thermoregulation in Lizards: importance of associated costs. *Science*, 184(4140): 1001-1003.
- Huey, R.B.; Pianka, E.R. & Hoffman, J.A. 1977. Seasonal variation in thermoregulatory behavior and body temperature of diurnal Kalahari lizards. *Ecology*, 58(5): 1066-1075.

- Ibargüengoytía, N.R. 2005. Field, selected body temperature and thermal tolerance of the syntopic lizards Phymaturus patagonicus and Liolaemus elongatus (Iguania: Liolaemidae). *Journal of Arid Environments*, 62(3): 435-448.
- Instituto de Hidrología, Meteorología y Estudios Ambientales (IDEAM). 2017. Promedios climatologicos: precipitación y temperatura media 1981-2010. Tiempo Y Clima. Instituto de Hidrología, Meteorología y Estudios Ambientales (IDEAM). Available: http://www.ideam.gov.co/web/tiempo-y-clima/clima.
- Instituto Distrital de Gestión de Riesgos y Cambio Climático (IDIGER). 2020.

 Catálogo de estaciones: Red Hidrometeorologica de Bogotá. Catálogo de estaciones: Red Hidrometeorologica de Bogotá. https://www.idiger.gov.co.
- Iraeta, P.; Monasterio, C.; Salvador, A. & Díaz, J. 2006. Mediterranean hatchling lizards grow faster at higher altitude: A reciprocal transplant experiment. *Functional Ecology*, 20(5): 865-872.
- Iraeta, P.; Salvador, A. & Díaz, J.A. 2013. Life-history traits of two Mediterranean lizard populations: a possible example of countergradient covariation. *Oecologia*, 172(1): 167-176.
- Körner, C. 2003. Alpine plant life. 2. ed. Berlin, Springer-Verlag.
- Körner, C. 2007. The use of 'altitude' in ecological research. *Trends in Ecology & Evolution*, 22(11): 569-574.
- Lima, S.L. & Dill, L.M. 1990. Behavioral decisions made under the risk of predation: a review and prospectus. *Canadian Journal of Zoology*, 68(4): 619-640.
- Loss, S.R. & Marra, P.P. 2017. Population impacts of free-ranging domestic cats on mainland vertebrates. *Frontiers in Ecology and the Environment*, 15(9): 502-509.
- Lott, D. 1991. Intraspecific variation in the social systems of wild vertebrates. In: Lott, D. (Ed.). Intraspecific variation in the social systems of wild vertebrates. Cambridge, Cambridge University Press. 233p. (Cambridge Studies in Behavioural Biology)
- Lozano-Contreras, G. & Schnetter, R. 1976. Estudios ecológicos en el Páramo de Cruz Verde, Colombia II. Las comunidades vegetales. *Caldasia*, 11: 53-68.
- Marquet, P.A.; Ortíz, J.C.; Bozinovié, F. & Jaksié, F.M. 1989. Ecological aspects of thermoregulation at high altitudes: the case of andean Liolaemus lizards in northern Chile. *Oecologia*, 81: 16-20.
- McCullough, E.C. & Porter, W.P. 1971. Computing Clear Day Solar Radiation Spectra for the Terrestrial Ecological Environment. *Ecology*, 52(6): 1008-1015.
- Méndez-Galeano, M.A. & Calderon-Espinosa, M. 2017. Thermoregulation in the Andean lizard Anolis heterodermus (Squamata: Dactyloidae) at high elevation in the Eastern Cordillera of Colombia. *Iheringia. Série Zoologia*, 107: 1-8.
- Méndez-Galeano, M.A.; Paternina-Cruz, R.F. & Calderón-Espinosa, M.L. 2020. The highest kingdom of Anolis: Thermal biology of the Andean lizard Anolis heterodermus (Squamata: Dactyloidae) over an elevational gradient in the Eastern Cordillera of Colombia. *Journal of Thermal Biology*, 89(102498).
- Monasterio, C.; Salvador, A.; Iraeta, P. & Díaz, J.A. 2009. The effects of thermal biology and refuge availability on the restricted distribution of an alpine Lizard. *Journal of Biogeography*, 36(9): 1673-1684.
- Moreno-Arias, R.A.; Rangel-Ch., J.O.; Quintero-Corzo, S. & Cárdenas-Arévalo, G. 2010. Abundancia de lagartijas en la alta montaña de la sabana de Bogotá y su relación con los cambios de origen antrópico. *In:* Rangel-Ch., J.O. (Ed.). *Colombia diversidad biótica X*. Instituto de Ciencias Naturales. p. 543-556.
- Morgan, E. 2004. Ecological significance of biological clocks. *Biological Rhythm Research*, 35: 3-12.

- Navas, C.A. 2002. Herpetological diversity along Andean elevational gradients: Links with physiological ecology and evolutionary physiology. *Comparative Biochemistry and Physiology A Molecular and Integrative Physiology*, 133(3): 469-485.
- Oberosler, V.; Groff, C.; lemma, A.; Pedrini, P. & Rovero, F. 2017. The influence of human disturbance on occupancy and activity patterns of mammals in the Italian Alps from systematic camera trapping. *Mammalian Biology*, 87: 50-61.
- Oliveira-Santos, L.G.R.; Zucco, C.A. & Agostinelli, C. 2013. Using conditional circular kernel density functions to test hypotheses on animal circadian activity. *Animal Behaviour*, 85(1): 269-280.
- Ortega, Z.; Mencía, A.; Martins, K.; Soares, P.; Ferreira, V.L. & Oliveira-Santos, L.G. 2019. Disentangling the role of heat sources on microhabitat selection of two Neotropical lizard species. *Journal of Tropical Ecology*, 35(4): 149–156.
- Parsons, P.A. 1990. The metabolic cost of multiple environmental stresses: Implications for climatic change and conservation. *Trends in Ecology and Evolution*, 5(9): 315-317.
- Paulissen, M.A. 2001. Ecology and behavior of Lizards of the parthenogenetic Cnemidophorus laredoensis Complex and their gonochoristic relative Cnemidophorus gularis: Implications for coexistence. *Journal of Herpetology*, 35(2): 282-292.
- Peñalver-Alcázar, M.; Aragón, P.; Breedveld, M.C. & Fitze, P.S. 2016. Microhabitat selection in the common lizard: implications of biotic interactions, age, sex, local processes, and model transferability among populations. *Ecology and Evolution*, 6(11): 3594-3607.
- Perez-Mellado, V. & de la Riva, I. 1993. Sexual size dimorphism and ecology: The case of a tropical Lizard, Tropidurus melanopleurus (Sauria: Tropiduridae). *Copeia*, 1993(4): 969-976.
- Pincheira-Donoso, D.; Tregenza, T. & Hodgson, D.J. 2007. Body size evolution in South American Liolaemus lizards of the boulengeri clade: a contrasting reassessment. *Journal of Evolutionary Biology*, 20(5): 2067-2071.
- Rangel-Ch., J.O. 2000. Clima. *In:* Rangel-Ch., J.O. (Ed.). *Colombia diversidad biótica III la región de vida paramuna de Colombia*. Bogotá D.C., Instituto de Ciencias, Universidad Nacional de Colombia, IDEAM, Academia Colombiana de Ciencias Exactas, Fisicas y Naturales. p. 85-125.
- Rangel-Ch., J.O.; Lowy-C., P.D.; Aguilar-P., M. & Garzón-C., A. 1997. *Colombia diversidad biotica, tipos de vegetacion en Colombia*. Bogotá D.C., Instituto de Ciencias, Universidad Nacional de Colombia, IDEAM, Academia Colombiana de Ciencias Exactas, Fisicas y Naturales.
- Ribeiro, L.B.; Sousa, B.M. & Gomides, S.C. 2009. Range structure, microhabitat use, and activity patterns of the saxicolous lizard Tropidurus torquatus (Tropiduridae) on a rock outcrop in Minas Gerais, Brazil. *Revista Chilena de Historia Natural*, 82(4): 577-588.
- Rodríguez Eraso, N.; Armenteras-Pascual, D. & Alumbreros, J.R. 2013. Land use and land cover change in the Colombian Andes: Dynamics and future scenarios. *Journal of Land Use Science*, 8: 154-174.
- Rodríguez-Barbosa, C.A.; Mendoza-Roldán, J.S. & Gómez Sánchez, D.A. 2017. Catálogo de Anfibios y Reptiles de Colombia Vol. 3(1): 67-74. *Catálogo de Anfibios y Reptiles de Colombia*, 3: 67-74.
- RStudio Team. 2018. RStudio: Integrated development for R. Boston, RStudio, Inc. http://www.rstudio.com.
- Sarmiento, G. 1986. Ecologically crucial features of climate in high tropical mountains. *In:* Vuilleumier, F. & Monasterio, M. (Eds.). *High Altitude Tropical Biogeography*. Oxford University Press, Oxford, pp. 11-45.
- Scheffers, B.R.; Edwards, D.P.; Macdonald, S.L.; Senior, R.A.; Andriamahohatra, L.R.; Roslan, N.; Rogers, A.M.; Haugaasen, T.; Wright, P. & Williams, S.E. 2017. Extreme thermal heterogeneity in structurally complex tropical rain forests. *Biotropica*, 49: 35-44.
- Siliceo-Cantero, H.H.; García, A. & Gao, Y. 2016. Abundance and habitat use of the lizard Sceloporus utiformis (Squamata: Phrynosomatidae) during

- the seasonal transition in a tropical environment. Revista Mexicana de Biodiversidad, 87(4): 1301-1307.
- Sinervo, B.; Méndez-de-la-Cruz, F.; Miles, D.B.; Heulin, B.; Bastiaans, E.; Villagrán-Santa Cruz, M.; Lara-Resendiz, R.; Martínez-Méndez, N.; Calderón-Espinosa, M.L.; Meza-Lázaro, R.N.; Gadsden, H.; Avila, L.J.; Morando, M.; De la Riva, I.J.; Sepulveda, P.V.; Rocha, C.F.D.; Ibargüengoytía, N.; Puntriano, C.A.; Massot, M.; Lepetz, V.; Oksanen, T.A.; Chapple, D.G.; Bauer, A.M.; Branch, W.R.; Clobert, J. & Sites-Jr., J.W. 2010. Erosion of Lizard diversity by climate change and altered thermal niches. *Science*, 328(5980): 894-899.
- Smith, G.R. & Ballinger, R.E. 2001. The ecological consequences of habitat and microhabitat use in lizards: A review. *Contemporary Herpetology*, 3: 1-13.
- Suggitt, A.J.; Platts, P.J.; Barata, I.M.; Bennie, J.J.; Burgess, M.D.; Bystriakova, N.; Duffield, S.; Ewing, S.R.; Gillingham, P.K.; Harper, A.B.; Hartley, A.J.; Hemming, D.L.; Maclean, I.M.D.; Maltby, K.; Marshall, H.H.; Morecroft, M.D.; Pearce-Higgins, J.W.; Pearce-Kelly, P.; Phillimore, A.B.; Albert B.; Price, Jeff T.; Pyke, A.; Stewart, J.E.; Warren, R.; Hill, J.K. 2017. Conducting robust ecological analyses with climate data. *Oikos*, 126(11): 1533-1541.
- Torres-Carvajal, O. 2007. A taxonomic revision of South American Stenocercus (Squamata: Iquania) Lizards. *Herpetological Monographs*, 21: 76.
- Torres-Carvajal, O. 2009. Sistemática filogenética de las lagartijas del género Stenocercus (Squamata: Iguania) de los Andes del norte Phylogenetic systematics of lizards of the genus Stenocercus (Squamata: Iguania) from the northern Andes. *Revista Mexicana de Biodiversidad*, 80(3): 727-740.
- Van Sluys, M.; Rocha, C.F.D.; Galdino, C.A.B. & Fontes, A.F. 2004. Diet, activity, and microhabitat use of two syntopic Tropidurus species (Lacertilia: Tropiduridae) in Minas Gerais, Brazil. *Journal of Herpetology*, 38(4): 606-611.
- Velasquez, J. & Gonzalez, L.A. 2010. Thermal ecology and activity pattern lizard *Tropidurus hispidus* (Sauria: Tropiduridae) in the east of Venezuela. *Acta Biologica Colombiana*, 15: 25-35.

- Vidal, M.A.; Habit, E.; Victoriano, P.; González-Gajardo, A. & Ortiz, J.C. 2010. Thermoregulation and activity pattern of the high-mountain lizard *Phymaturus palluma* (Tropiduridae) in Chile. *Zoologia*, 27: 13-18.
- Vitt, L.J. 1991. Ecology and life history of the wide-foraging lizard *Kentropyx* calcarata (Teiidae) in Amazonian Brazil. Canadian Journal of Zoology, 69(11): 2791-2799.
- Vitt, L.J. & Zani, P.A. 1996. Ecology of the elusive tropical lizard Tropidurus [= Uracentron] flaviceps (Tropiduridae) in lowland rain forest of Ecuador. Herpetologica, 52(1): 121-132.
- Vitt, L.J.; Colli, G.R.; Caldwell, J.P.; Mesquita, D.O.; Garda, A. & França, F.G.R. 2007. Detecting Variation in Microhabitat Use in Low-Diversity LizardAssemblages across Small-Scale Habitat Gradients. *Journal of Herpetology*, 41(4): 654-663.
- Vitt, L.J.; Zani, P.A. & Avila-Pires, T.C.S. 1997. Ecology of the arboreal tropidurid lizard Tropidurus (= Plica) umbra in the Amazon region. Canadian Journal of Zoology, 75(11): 1876-1882.
- Woinarski, J.C.Z.; Murphy, B.P.; Palmer, R.; Legge, S.M.; Dickman, C.R.; Doherty, T.S.; Edwards, G.; Nankivell, A.; Read, J.L. & Stokeld, D. 2018. How many reptiles are killed by cats in Australia? Wildlife Research, 45(3): 247–266.
- Yan, Y.; Mao, K.; Shi, J.; Piao, S.; Shen, X.; Dozier, J.; Liu, Y.; Ren, H. li & Bao, Q. 2020. Driving forces of land surface temperature anomalous changes in North America in 2002-2018. Scientific Reports, 10: 6931.
- Zamora-Camacho, F.J.; Reguera, S.; Moreno-Rueda, G. & Pleguezuelos, J.M. 2013. Patterns of seasonal activity in a Mediterranean lizard along a 2200 m altitudinal gradient. *Journal of Thermal Biology*, 38: 64-69.

APPENDIX I. SUPPLEMENTARY TABLES

Table S1. Environmental temperature (°C) throughout the day for the sampled days in La Chacua.

Hour/Date	31/05/14	08/06/14	14/06/14	21/06/14	Hour/Date	31/05/14	08/06/14	14/06/14	21/06/14	Hour/Date	31/05/14	08/06/14	14/06/14	21/06/14
0:00	15.59	14.89	14.85	14.74	8:00	16.53	17.35	15.69	15.69	16:00	18.99	17.34	15.70	17.09
0:30	15.35	15.24	14.80	14.47	8:30	16.95	17.42	16.05	15.98	16:30	17.68	17.07	15.60	17.00
1:00	15.43	15.53	14.71	14.72	9:00	17.25	17.71	16.72	17.08	17:00	17.73	16.72	15.37	16.70
1:30	15.50	14.66	14.60	14.54	9:30	17.74	18.05	16.72	17.99	17:30	17.20	16.45	15.34	16.40
2:00	15.05	14.56	14.37	14.52	10:00	17.66	18.64	17.18	17.85	18:00	16.80	16.05	14.94	16.14
2:30	14.39	14.54	14.43	14.56	10:30	17.81	18.24	17.97	18.64	18:30	16.69	15.95	14.90	15.98
3:00	14.58	14.47	14.63	14.54	11:00	18.51	18.08	19.09	19.17	19:00	16.51	15.86	15.02	15.92
3:30	14.61	14.47	14.81	14.71	11:30	18.68	19.18	19.41	19.14	19:30	16.14	15.68	15.00	15.87
4:00	14.72	14.32	14.85	14.71	12:00	18.24	18.76	19.09	19.00	20:00	16.19	15.56	14.92	15.86
4:30	14.83	14.17	14.74	14.85	12:30	17.61	18.42	19.09	19.02	20:30	16.27	15.48	14.90	15.94
5:00	14.78	14.17	14.70	14.71	13:00	19.23	18.44	18.43	19.12	21:00	16.20	15.53	15.05	16.01
5:30	14.70	14.35	14.87	14.72	13:30	18.67	18.60	19.80	18.45	21:30	16.12	15.55	14.97	15.83
6:00	14.75	14.99	14.96	14.81	14:00	18.48	19.12	18.99	19.05	22:00	16.00	15.41	14.79	15.57
6:30	15.05	16.06	15.21	14.42	14:30	18.13	18.54	17.57	19.12	22:30	15.85	15.33	14.88	15.38
7:00	15.42	16.65	15.40	15.08	15:00	19.17	18.42	15.82	18.39	23:00	15.81	15.35	14.66	15.27
7:30	15.85	16.43	15.65	15.62	15:30	19.33	17.15	15.66	17.82	23:30	15.65	15.18	14.52	15.34

Table S2. Environmental temperature (°C) throughout the day for the sampled days in Las Moyas.

Hour/Date	07/08/18	08/08/18	11/08/19	61/80/61	20/08/18	Hour/Date	07/08/18	08/08/18	11/08/19	61/80/61	20/08/18	Hour/Date	07/08/18	08/08/18	11/08/19	19/08/19	20/08/18
0:00	7.32	7.50	•		8.31	8:00	10.24	8.97		7.98	10.47	16:00	8.33	11.43	14.57	11.20	12.84
0:30	7.15	7.35			8.47	8:30	10.52	9.13		7.94	10.52	16:30	8.36	10.47	11.56	10.40	12.34
1:00	7.41	7.03			8.53	9:00	11.25	9.39	11.48	8.02	10.24	17:00	9.02	9.71	10.01	10.24	13.73
1:30	7.32	7.04			8.52	9:30	13.90	10.28	13.22	7.96	10.37	17:30	9.89	9.08	9.03	10.97	11.79
2:00	7.63	7.18			8.40	10:00	15.01	11.19	12.43	8.06	10.87	18:00	9.99	8.80	8.89	9.87	9.49
2:30	7.81	7.18			8.37	10:30	15.09	11.20	13.45	8.03	11.46	18:30	8.88	8.60	8.87	8.37	8.92
3:00	7.76	7.10			8.22	11:00	12.75	12.23	14.82	8.23	12.43	19:00	9.62	8.67	8.33	8.39	8.94
3:30	8.05	6.99			8.04	11:30	11.43	12.45	15.10	8.35	12.62	19:30	9.04	8.47	8.49	8.86	9.19
4:00	7.95	6.77			7.97	12:00	10.33	11.13	14.76	8.41	12.87	20:00	8.75	8.34	8.52	9.00	8.95
4:30	7.58	7.14	8	.43	8.02	12:30	9.96	11.14	14.73	9.04	15.41	20:30	8.60	7.69	8.45	9.01	8.74
5:00	7.64	7.48	8	.35	8.03	13:00	10.08	10.45	15.03	9.45	14.38	21:00	8.05	7.57	8.46	9.05	8.59
5:30	7.76	7.52	8	.28	7.85	13:30	9.95	11.12	16.61	10.08	13.40	21:30	8.08	7.71	8.48	8.56	8.51
6:00	7.96	7.60	8	.29	8.04	14:00	10.42	12.97	16.05	10.24	12.26	22:00	7.87	7.66	8.52	8.46	8.37
6:30	8.12	7.81	8	.27	8.31	14:30	10.26	12.66	14.31	10.69	12.07	22:30	7.61	7.59	8.39	8.62	8.25
7:00	8.73	8.18	8	.23	8.66	15:00	10.18	12.06	13.61	11.99	13.04	23:00	7.55	7.64	8.39	8.50	8.42
7:30	9.48	8.68	7.	.94	10.12	15:30	8.80	11.31	12.79	11.24	12.18	23:30	7.48	7.55	8.33	8.91	8.37

Table S3. Environmental temperature (°C) throughout the day for the sampled days in Guanentá.

Hour/Date	20/09/18	21/00/18	22/09/18	23/09/18	15/02/19	16/02/19	17/02/19	07/04/19	Hour/Date	20/09/18	21/00/18	22/09/18	23/09/18	15/02/19	16/02/19	17/02/19	07/04/19	Hour/Date	20/09/18	21/00/18	22/09/18	23/09/18	15/02/19	16/02/19	17/02/19	07/04/19
0:00	5	4.3	5.5	4.3	5.6	5.8	4.5	5.8	8:00	7.5	8.1	7.3	5.8	11.2		9.2	6.1	16:00	11.4	10.1	10.6	8.8	10.8	8.7	7.5	8.4
0:30	5.1	4.4	5.7	4.3					8:30	8.8	9.3	8.4	6.4					16:30	11.2	9.5	10.6	9.3				
1:00	5	4.6	5.7	5.1	6.2	4.6	4.5	5.3	9:00	9.3	9.9	9.1	6.6	14.2	11.5	12	8.9	17:00	9.2	9.6	9.9	8.2	9.7	7.2	7.6	8.8
1:30	5.2	4.5	5.6	5.3					9:30	10.5	11.2	9.2	7.3					17:30	8.6	8.8	8.9	7.3				
2:00	5.2	4.8	5.6	5.8	5.2	5.4	4.3	5.5	10:00	11.3	11.2	10.1	8.1	14.6	9.4	13.5	10.6	18:00	6.1	7.6	6.7	6.4	9.1	6.4	6.8	7.4
2:30	5.2	5.2	5.7	4.8					10:30	11.4	11.9	11.2	9.4					18:30	5.4	7	5.3	6				
3:00	5.2	4.4	5.5	5.3	4.7	3.1	5.8	4.8	11:00	11.9	12.6	10.4	10.3	12.9	9.7	15.2	11.1	19:00	5.2	6.1	4.9	6.3	6.2	6.3	6.6	6.8
3:30	5.2	4.4	5.2	5					11:30	12.3	13.7	10.4	9.3					19:30	4.9	5.8	5.2	6.4				
4:00	4.9	5.2	5.2	5.2	5.8	4.4	6.2	2.8	12:00	13.1	14.6	10.6	9.9	14.6	11	12.1	13.3	20:00	4.2	5.9	6	6.3	4.7	6.5	6.4	7.1
4:30	4.5	4.6	4.9	5.1					12:30	13.1	13.1	13	9.3					20:30	4.7	5.7	6	6.1				
5:00	4.5	4.1	4.6	4.9	6.4	5.1	4.1	2.9	13:00	12.6	15.1	13.8	9	14.7	11.9	12.1	11.9	21:00	5.2	5.9	5.9	5.8	4.3	6.7	6.5	6.2
5:30	4.2	4	4.3	4.8					13:30	12.9	13.5	12.5	8.3					21:30	5.4	6	5.7	5.2				
6:00	3.8	4.3	4.6	4.7	5.2	2.8	5.8	3	14:00	12.6	13	11.4	9.6	11.3	13.2	11	10.6	22:00	5.3	5.9	5.9	4.8	4.7	6.6	6.4	6
6:30	3.8	4.6	5	4.7					14:30	13.2	12.1	11.1	10.1					22:30	4.9	6.1	5	5.2				
7:00	4.2	4.9	5.5	4.8	6.3	3.1	6.9	4.4	15:00	11.4	12.4	10.6	10.4	11.6	10.9	9.5	10.4	23:00	4.1	5.9	5.4	4.8	4.2	5.9	6.1	6.3
7:30	6.1	6.7	6.2	5.3					15:30	11.8	11	10.4	8.8					23:30	3.9	5.9	5	4.6				

APPENDIX II. SUPLEMENTARY FIGURES

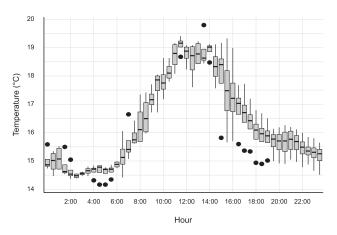


Figure S1. Environmental temperature fluctuation throughout the day in La Chacua.

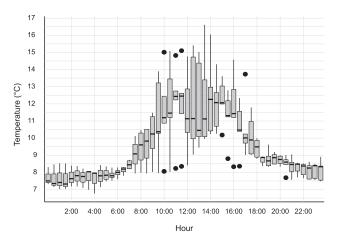


Figure S2. Environmental temperature fluctuation throughout the day at Las Moyas.

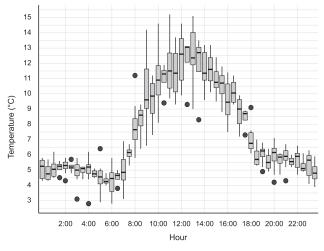


Figure S3. Environmental temperature fluctuation throughout the day in Guanentá.