Note

General procedure to initialize the cyclic soil water balance by the Thornthwaite and Mather method

Durval Dourado-Neto¹; Quirijn de Jong van Lier²; Klaas Metselaar³; Klaus Reichardt^{4*}; Donald R. Nielsen⁵

¹USP/ESALQ - Depto. de Produção Vegetal, C.P. 09 - 13418-900 - Piracicaba, SP - Brasil. ²USP/ESALQ - Depto. de Ciências Exatas. C.P. 09 - 13418-900 - Piracicaba, SP - Brasil. ³WUR - Dept. of Environmental Sciences, Postbus 47 - 6700AA - Wageningen - The Netherlands. ⁴USP/CENA, Lab. de Física do Solo, C.P. 96 - 13400-970 - Piracicaba, SP - Brasil. ⁵UCD - Dept. of Land, Air and Water Resources - 95616 - Davis, CA - USA. *Corresponding author <klaus@cena.usp.br>

ABSTRACT: The original Thornthwaite and Mather method, proposed in 1955 to calculate a climatic monthly cyclic soil water balance, is frequently used as an iterative procedure due to its low input requirements and coherent estimates of water balance components. Using long term data sets to establish a characteristic water balance of a location, the initial soil water storage is generally assumed to be at field capacity at the end of the last month of the wet season, unless the climate is (semi-) arid when the soil water storage is lower than the soil water holding capacity. To close the water balance, several iterations might be necessary, which can be troublesome in many situations. For (semi-) arid climates with one dry season, Mendonça derived in 1958 an equation to quantify the soil water storage monthly at the end of the last month of the wet season, which avoids iteration procedures and closes the balance output estimates. In this note, an equation to express the water storage for the case of the occurrence of more than one dry season per year is presented as a generalization of Mendonça's equation, also avoiding iteration procedures.

Key words: actual and reference evapotranspiration, deficit and excess water

Critério geral para iniciar o balanço hídrico pelo método de Thornthwaite e Mather

RESUMO: O método original de Thornthwaite e Mather, proposto em 1955 para calcular o balanço hídrico semanal, é utilizado com freqüência devido à baixa exigência de dados de entrada e da obtenção de estimativas coerentes dos parâmetros do balanço. Como valor inicial para o início dos cálculos, geralmente assume-se que o armazenamento de água encontra-se na capacidade de campo ao fim do último mês da estação chuvosa. Ele será menor que a capacidade de campo em casos de climas áridos e semi-áridos. Para fechar o balanço, muitos ciclos iterativos podem ser necessários, o que pode ser complicado em muitas situações. Para climas áridos e semi-áridos com apenas uma estação seca, Mendonça desenvolveu em 1958 uma equação para quantificar o armazenamento no último mês da estação chuvosa, que permite fechar o balanço em um ciclo apenas. O balanço hídrico diário torna-se necessário para se obter estimativa de saídas mais precisas. Nessa nota, é apresentada uma rotina para expressar o armazenamento de água para o caso da ocorrência de mais de uma estação seca, uma situação que é bastante relevante quando é feito o balanço em escala diária, em regiões áridas e semi-áridas. Palavras-chave: evapotranspiração real e de referência, deficiência e excedente hídrico

Introduction

Climatologic soil water balance estimation is an important tool for edaphological characterization (Martin et al., 2008). Among the methods to estimate the soil water balance from simple soil and climate data, the method proposed by Thornthwaite and Mather (1955) is one of the most widely used. This procedure allows estimating the actual evapotranspiration, soil water deficit and excess. Therefore, it is especially useful for evaluating the effectiveness of agricultural practices (Dunne and Leopold, 1970; Black, 1996; Silva et al., 2006; Bruno et al., 2007; Sparovek et al., 2007).

Soil water balance as estimated by the Thornthwaite and Mather (1955) method (monthly scale) can be applied for climate classification, hydrological characterization for water management, environmental studies; and agricultural planning to define land use and agricultural practices. To initiate the calculation procedure, soil water storage is assumed to be at field capacity at the end of the last month of the wet season. However, in arid and semi-arid regions this soil water storage will be lower than the soil water holding capacity. For (semi-) arid climates with one dry (and one wet) season, Mendonça (1958) derived an equation to quantify the soil water storage at the end of the last month of the wet season, without the need of iterations. Many authors have used the original Thornthwaite and Mather's model (Alley, 1984), while others have shown that this procedure can also be applied to smaller time scale (Eaton, 1995; Swanson, 1996), modifying the original model in an effort to improve certain components of the water balance. Steenhuis and Van Der Molen (1986) and Rushton et al. (2006) presented a study of the Thornthwaite's method at a daily scale.

The uses of a monthly scale in water balance models can, for example, lead to as much as a 25% underestimate of groundwater recharge (Rushton and Ward, 1979). The recharge estimation tends to decrease if the time scale is lower. If the accounting period is longer than ten days, Howard and Lloyd (1979) also demonstrated that large errors could occur in the water balance.

A modified Thornthwaite and Mather's model was applied by Swanson (1996) in Wisconsin. The recharge was considerably lower than needed for the successful calibration of a regional groundwater flow model (Krohelski et al., 2000). One of the main explanations for the low estimates was related to the use of a monthly scale in the water balance calculations. Thornthwaite and Mather (1957) gave a brief example of a daily application, because this is needed for more accurate water balance output estimates. They reported that their procedure could theoretically be used at a daily scale.

In this note, an equation that generalizes the approach of Mendonça (1958) is proposed to determine the initial soil water storage without making use of iterations, for locations with more than one dry and wet seasons per year, a situation which becomes especially relevant in arid and semi-arid climates.

Theoretical background

The monthly cyclic water balance (Thornthwaite and Mather, 1955)

The basic equation to estimate the actual soil water storage (A, mm) is (Thornthwaite and Mather, 1955) (Appendix A):

$$A = A_{\rm C} \cdot \mathrm{e}^{-\frac{L}{A_{\rm C}}} \tag{1}$$

where L is the accumulated potential water loss (mm), defined as the accumulated sum of the difference between pluvial precipitation (P, mm) and potential evapotranspiration (ETo, mm) (equation 3) and A_c is the soil water holding capacity (mm):

$$A_{c} = (\theta_{f} - \theta_{w})Z_{e}$$
⁽²⁾

where Z_{e} is effective root depth (mm), θ_{f} and θ_{w} are, respectively, the field capacity and the wilting point soil water contents (cm³ cm⁻³).

Using *i* as an index to number the chosen period during the year (for the monthly case, i = 1, 2, ..., 12), we have:

If $(P_i - ETo_i) < 0$ (case I - dry season):

$$L_{i} = L_{i-1} - (P_{i} - ETo_{i})$$
(3)

and

$$A_i = A_{\rm C} \cdot e^{\frac{-L_i}{A_{\rm C}}} \tag{4}$$

If $(P_i - ETo_i) \ge 0$ (case II - wet season):

$$A_{i} = A_{i-1} + (P_{i} - ETo_{i}); \text{ if } A_{i} \ge A_{C} \text{ then } A_{i} = A_{C}$$

$$(5)$$

and

$$L_i = -A_{\rm C} . \ln \left(\frac{A_i}{A_{\rm C}}\right) \tag{6}$$

The actual evapotranspiration (ETa_i, mm) , for the period *i*, can be computed as follows:

$$\Delta A_i = A_i - A_{i-1} \tag{7}$$

$$ETa_i = P_i + \Delta A_i \tag{8}$$

where ΔA_i is the soil water storage change between the periods *i* and *i*-1.

The soil water deficit (D, mm) and excess (E, mm) can be calculated as follows:

case I (dry season):

$$D_i = ETo_i - ETa_i \tag{9}$$

$$E_i = 0 \tag{10}$$

case II (wet season):

$$D_i = 0$$
 (11)

$$E_i = P_i - ETo_i - \Delta A_i \tag{12}$$

Procedures to estimate soil water storage at the end of the wet season

Thornthwaite and Mather (1955)

The soil water storage A_i is assumed to be at its maximum value A_C (field capacity) at the end of the last month of the wet season. Hence, for this month corresponding to the last month of the wet season, $L_{i,i} = 0$ (Figure 1). The iterative calculation procedure begins in month *i*, the first month of the dry season using equations (3) and (4), as schematically presented in Figure 1. In the case of arid and semi-arid conditions, for which field capacity is not even reached at the end of a wet season, this procedure applied iteratively until conver-

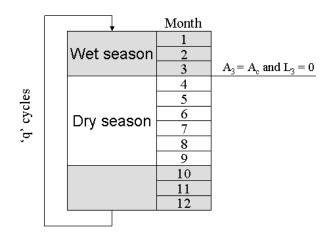


Figure 1 - A schematic example of the Thornthwaite and Mather's (1955) procedure to initialize the cyclic monthly soil water balance.

gence of the monthly values of soil water storage is reached leads to an inconvenient calculation routine.

Mendonça (1958)

To avoid the need of the iterative computing procedure described above for the case of a dry climate, Mendonça (1958) proposed a procedure (Figure 2) to initialize the cyclic monthly soil water balance for those cases in which one wetter season can be identified. Using the expressions:

$$\alpha = e^{-\lambda} \tag{13}$$

with

$$\alpha = \frac{A}{A_{\rm C}} \tag{14}$$

$$\lambda = \frac{L}{A_{\rm C}} \tag{15}$$

A system of two equations and two unknown variables x and y (Figure 2) can be written based on equations (13), (14) and (15):

 $y + p = e^{-x}$ (end of wet season) (16)

$$y = e^{-(x+n)}$$
 (end of dry season) (17)

where y is A per unit of A_{c} (y = α) in last month of the dry season, x is L per unit of $A_{c}(x = \lambda)$ in the last month of the wet season, and L_d , L_m , n and p are defined as:

$$\mathcal{L}_{d} = -\sum_{i=a}^{b} \left(\mathbf{P}_{i} - \mathbf{ETo}_{i} \right); \text{ if } \left(\mathbf{P}_{i} - \mathbf{ETo}_{i} \right) < 0 \text{ and } b \ge a$$
(18)

$$L_{d} = -\sum_{i=a}^{12} (P_{i} - ETo_{i}) - \sum_{i=1}^{b} (P_{i} - ETo_{i}); \text{ if } (P_{i} - ETo_{i}) < 0$$

and if
$$b < a$$
 (18a)

$$L_{w} = \sum_{i=b+1}^{12} (P_{i} - ETo_{i}) + \sum_{i=1}^{a-1} (P_{i} - ETo_{i}); \text{ if } (P_{i} - ETo_{i}) \ge 0 \text{ and}$$

if $b \ge a$ (19)

Month Wet season 2 3 $\lambda = x$ and $\alpha = y + p$ 4 one cycle 5 6 Dry season 7 8 9 $\lambda = x + n$ and $\alpha = y$ 10 11 12

Figure 2 - A schematic example of the Mendonça (1958) procedure to initialize the cyclic monthly soil water balance for arid and semi-arid areas with just one wet season.

$$L_{w} = \sum_{i=b+1}^{a-1} (P_{i} - ETo_{i}); \text{ if } (P_{i} - ETo_{i}) \ge 0 \text{ and if } b < a: (19a)$$

$$n = \frac{L_d}{A_C}$$
(20)

$$p = \frac{L_w}{A_C}$$
(21)

where a and b are the numbers of order of the first and the last month of the dry season, respectively.

To estimate L in the last month of the wet season of a cyclic monthly soil water balance, Mendonça (1958) proposed:

$$L = -A_{\rm C} \cdot \ln\left(\frac{p}{1 - e^{-n}}\right) = -A_{\rm C} \cdot x \tag{22}$$

This equation allows L to be obtained in a straightforward way whereas it would take several cycles to find L by convergence using the original Thornthwaite and Mather procedure.

The proposed procedure

A general procedure is proposed analogous to the Mendonça procedure, but for cases where more than one dry and wet seasons can be identified, irrespective of the time step within the period considered for analysis. This approach becomes relevant especially when using daily or weekly time scales (calculation steps, input data). The general equation to define L at the last period of the first wet season, in case of two (Figure 3) and three (Figure 4) dry and wet seasons, allowing the computation of soil water storage at the first period of the subsequent dry season are, respectively (Appendix B and C):

$$L = -A_{\rm C} . \ln \left[\frac{p_1 + p_2 . e^{-n_2}}{1 - e^{-(n_1 + n_2)}} \right] \text{(two dry seasons)}$$
(23)

$$L = -A_{\rm C} \cdot \ln \left[\frac{p_1 + p_2 \cdot e^{-(n_2 + n_3)} + p_3 \cdot e^{-n_3}}{1 - e^{-(n_1 + n_2 + n_3)}} \right]$$

(three dry seasons) (24)

Sci. Agric. (Piracicaba, Braz.), v.67, n.1, p.87-95, January/February 2010

For the case of k dry seasons, the general equation to define L at the last period of the first wet season (Figure 5) is:

$$L = -A_{C} \cdot \ln \left(\frac{p_{1} + \sum_{i=2}^{k} p_{i} \cdot e^{-\sum_{j=i}^{k} n_{j}}}{\frac{1}{1 - e^{-\sum_{i=1}^{k} n_{i}}}} \right) (k \ge 1)$$
(25)

If k = 1, equation (25) reduces to equation (22) as proposed by Mendonça (1958) for just one dry season (Table 1).

Results and Discussion

The application of the Thornthwaite and Mather (1955) procedure to initialize the climatic cyclic soil water balance (L = 0 mm) (Tables 2 and 4, with one wet season in March; and Tables 3 and 5, with two wet sea-

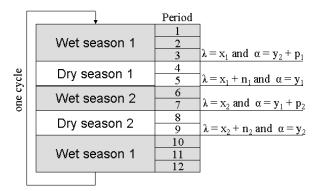



Figure 3 - A schematic example to illustrate the procedure of beginning the cyclic soil water balance, for arid and semi-arid areas, with two dry seasons.

sons in February and November) for Petrolina (State of Pernambuco, Brazil), results in L = 399.8460 mm and L = 436.2771 mm, respectively, after four (q = 4) iterations (in both cases).

Using the Mendonça (1958) procedure (ME) (Table 1), for the case of a single dry period in Petrolina (Table 2 and 4), the accumulated potential water loss (L, mm) at the end of the last month of the wet season is calculated directly using parameters shown in Table 6. Using the proposed procedure (PP) (Table 1, equation 25), the accumulated potential water loss (L_2 , mm) at the onset of the first dry season (February) is calculated directly (Table 7).

The Thornthwaite and Mather (1955) soil water balance method is popular in regions with low data availability. To apply this method in dry climates, an initial



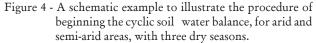


Table 1 - Procedures (Thornthwaite and Mather - TM, Mendonça - ME, and the proposed procedure - PP) to estimate initial parameters for a cyclic soil water balance based on the Thornthwaite and Mather (1955) method, defining the accumulated potential water loss L at the last period of the wet season.

Procedure	Number of seasons	Equation for accumulated potential water loss	Equation #	Figure #
ТМ	k	L = 0	-	1
ME	1	$L = -A_{\rm C} \cdot \ln \left(\frac{p}{1 - e^{-n}} \right)$	22	2
РР	2	$L = -A_{\rm C} \cdot \ln \left[\frac{p_1 + p_2 \cdot e^{-n_2}}{1 - e^{-(n_1 + n_2)}} \right]$	23	3
РР	3	$L = -A_{\rm C} \cdot \ln \left[\frac{p_1 + p_2 \cdot e^{-(n_2 + n_3)} + p_3 \cdot e^{-n_3}}{1 - e^{-(n_1 + n_2 + n_3)}} \right]$	24	4
РР	k	$L = -A_{\rm C} \cdot \ln\left(\frac{p_1 + \sum_{i=2}^{\rm k} p_i \cdot \exp\left(-\sum_{j=i}^{\rm k} n_j\right)}{1 - \exp\left(-\sum_{i=1}^{\rm k} n_i\right)}\right)$	25	5

Sci. Agric. (Piracicaba, Braz.), v.67, n.1, p.87-95, January/February 2010

Manth	DETO		4	Iteration 1		Iteratio	Iteration 2		Iteration 3		Iteration 4	
Month	<i>P-ET0</i> 0	L	A -	L	A	L	A	L	Α	L	Α	
J	-70.9			921.3599	0.0787	1320.0009	0.0032	1321.2054	0.0032	1321.2059	0.0032	
F	-52.9			974.2605	0.0515	1372.9014	0.0021	1374.1059	0.0021	1374.1064	0.0021	
М	5.1	0.0000	125.0000	398.6409	5.1510	399.8455	5.1016	399.8460	5.10 16	<u>399.8460</u>	5.1016	
А	-42.4	42.4423	89.0124	441.0832	3.6680	442.2878	3.6328	442.2883	3.6328			
М	-78.8	121.2242	47.3952	519.8652	1.9531	521 .0 697	1.9343	521.0702	1.9343			
J	-97.8	219.0062	21.6773	617.6471	0.8933	618.8516	0.8847	618.8521	0.8847			
J	-94.8	313.7881	10.1554	712.4290	0.4185	713.6336	0.4145	713.6341	0.4145			
А	-103.8	417.5700	4.4271	816.2110	0.1824	817.4155	0.1807	817.4160	0.1807			
S	-118.4	536 .0 123	1.7164	934.6532	0.0707	935.8578	0.0700	935.8583	0.0700			
0	-142.3	678.2856	0.5499	1076.9265	0.0227	1078.1310	0.0224	1078.1315	0.0224			
Ν	-113.3	791.5588	0.2222	119 0. 1998	0.0092	1191.4043	0.0091	1191.4048	0.0091			
D	-58.9	850.4594	0.1387	1249.1003	0.0057	1250.3048	0.0057	1250.3053	0.0057			
ΔL_3				-398.6409		-1.2045		-0.0005		0.0000		

Table 2 - The Thornthwaite and Mather procedure to initialize the climatic cyclic soil water balance (one wet season - March). Petrolina-PE, Brazil (period: 1975 to 2006).

 ET_0 : reference evapotranspiration (mm); *P*: pluvial precipitation (mm); *L*: accumulated potential water loss (mm); *A*: soil water storage (mm); *A*c = 125 mm (soil water holding capacity).

Table 3 - The Thornthwaite and Mather procedure to initialize the climatic cyclic water balance (two wet seasons – February and November). Petrolina-PE, Brazil (year: 1976).

Manala	DETA	T	L	4	Iteratio	n 1	Iteratio	on 2	Iteratio	n 3	Iteratio	n 4
Monui	<i>P-ET0</i> 0	L	A -	L	A	L	Α	L	A	L	Α	
J	-124.8			656.6815	0.6537	660.8464	0.6323	66 0.847 2	0.6323	660.8472	0.6323	
E	3.2	0.0000	125.0000	435.5765	3.8332	436.2770	3.8118	436.2771	3.8118	436.2771	3.8118	
Μ	-113.4	113.3924	5 0. 4597	548.9689	1.5474	549.6694	1.5387	549.6695	1.5387			
А	-112.2	225.6381	2 0. 5571	661.2147	0.6304	661.9152	0.6269	661.9153	0.6269			
М	-124.5	350.1839	7.5901	785.7604	0.2328	786.4609	0.2315	786.4610	0.2315			
J	-100.3	450.4395	3.4035	886.0160	0.1044	886.7165	0.1038	886.7166	0.1038			
J	-86.2	536.6592	1.7075	972.2358	0.0524	972.9363	0.0521	972.9364	0.0521			
А	-96.9	633.5920	0.7863	1069.1685	0.0241	1069.8690	0.0240	1 0 69 . 8691	0.0240			
S	-108.6	742.2027	0.3298	1177.7792	0.0101	1178.4797	0.0101	1178.4799	0.0101			
0	-73.3	815.5171	0.1834	1251.0936	0.0056	1251.7941	0.0056	1251.7942	0.0056			
N	5.2	392.1310	5.4263	396.2959	5.2485	396.2967	5.2485	<u>396.2967</u>	5.2485			
D	-139.7	531.8662	1.7743	536.0311	1.7161	536.0318	1.7161	536.0318	1.7161			
ΔL_2				-435.5765		-0.7005		-0.0001		<u>0.0000</u>		
ΔL_{11}				-4.1649		-0.0007		0.0000				

 ET_0 : reference evapotranspiration (mm); P: pluvial precipitation (mm); L: accumulated potential water loss (mm); A: soil water storage (mm); Ac = 125 mm (soil water holding capacity).

accumulated potential water loss must be estimated which, according to Thornthwaite and Mather (1955) can be done in an iterative procedure. As this iterative method is quite cumbersome, we propose a straightforward calculation procedure to calculate this initial accumulated potential water loss; a similar equation had already been proposed by Mendonça (1958), but unlike his equation, the one we deduced allows to express the water storage for the case of the occurrence of more than one dry seasons per year, a situation which becomes especially relevant when the soil water balance is estimated at a daily scale in arid and semi-arid climates. The procedure is meant to substitute for the originally proposed iterative routine. An example of application shows a perfect agreement between the proposed procedure and the original (iterative) procedure.

	, u		/						
Month	Т	ЕТо	Р	L	Α	ΔΑ	ET_{a}	D	Ε
J	27	142.9	72	1321.2059	0.0032	0.0	72.0	70.9	0.0
F	27	142.9	90	1374.1064	0.0021	0.0	90.0	52.9	0.0
М	27	142.9	148	<u>399.8460</u>	5.10 16	5.1	142.9	0.0	0.0
А	26	124.4	82	442.2883	3.6328	-1.5	83.5	41.0	0.0
М	25	107.8	29	521.0702	1.9343	-1.7	30.7	77.1	0.0
J	25	107.8	10	618.8521	0.8847	-1.0	11.0	96.7	0.0
J	25	107.8	13	713.6341	0.4145	-0.5	13.5	94.3	0.0
А	25	107.8	4	817.4160	0.1807	-0.2	4.2	103.5	0.0
S	26	124.4	6	935.8583	0.0700	-0.1	6.1	118.3	0.0
0	28	163.3	21	1078.1315	0.0224	0.0	21.0	142.2	0.0
Ν	28	163.3	50	1191.4048	0.0091	0.0	50.0	113.3	0.0
D	27	142.9	84	1250.3053	0.0057	0.0	84.0	58.9	0.0
Total	26.3	1,578.2	609.0				609.0	969.2	0.0

Table 4 - Climatic cyclic water balance (one dry season - March) using the Thornthwaite and Mather method. Petrolina-PE, Brazil (period: 1975 to 2006).

T: air temperature (°C); ET_0 : reference evapotranspiration (mm); *P*: pluvial precipitation (mm); *L*: accumulated potential water loss (mm); *A*: soil water storage (mm); ΔA : soil water storage change (mm); ET_a : actual evapotranspiration (mm); *D*: water deficit (mm); *E*: water excess (mm); $A_c = 125$ mm (soil water holding capacity).

*http://www.theweathernetwork.com/index.php?product=statistics&pagecontent=C03198.

Table 5 - Climatic cyclic water balance (two dry seasons) using the Thornthwaite and Mather method. Petrolina-PE, Brazil (year: 1976).

	⁽)	/							
Month	Т	ЕТо	Р	L	Α	ΔΑ	ET_{a}	D	Ε
J	27	143.5	19	660.8472	0.6323	-1.1	19.8	123.7	0.0
E	25	107.4	111	436.2771	3.8118	3.2	107.4	0.0	0.0
М	26	126.2	13	549.6695	1.5387	-2.3	15.1	111.1	0.0
А	26	124.5	12	661.9153	0.6269	-0.9	13.2	111.3	0.0
М	26	124.5	0	786.4610	0.2315	-0.4	0.4	124.2	0.0
J	25	103.1	3	886.7166	0.1038	-0.1	2.9	100.1	0.0
J	23	88.1	2	972.9364	0.0521	-0.1	2.0	86.2	0.0
А	24	97.4	1	1069.8691	0.0240	0.0	0.5	96.9	0.0
S	26	118.1	10	1178.4799	0.0101	0.0	9.5	108.6	0.0
0	26	122.9	50	1251.7942	0.0056	0.0	49.6	73.3	0.0
N	27	134.7	140	<u>396.2967</u>	5.2485	5.2	134.7	0.0	0.0
D	27	145.3	6	536.0318	1.7161	-3.5	9.1	136.2	0.0
Total	25.5	1,435.8	364.2				364.2	1 ,07 1.6	0.0

T: air temperature (°C); ET_0 : reference evapotranspiration (mm); *P*: pluvial precipitation (mm); *L*: accumulated potential water loss (mm); *A*: soil water storage (mm); ΔA : soil water storage change (mm); ET_a : actual evapotranspiration (mm); *D*: water deficit (mm); *E*: water excess (mm); $A_c = 125$ mm (soil water holding capacity).

*http://www.theweathernetwork.com/index.php?product=statistics&pagecontent=C03198.

Table 6 - Values of the auxiliary parameters (L_d , L_w , n, p and x), the accumulated potential water loss in March (L_3 , mm), for one wet season (k = 1), using Mendonça's procedure (Table 4). Petrolina-PE, Brazil (period: 1975 to 2006).

L_d (mm)	$L_w \text{ (mm)}$	п	Р	x	$L_3 \text{ (mm)}$
974.2605	5.0995	7.7941	0.0408	3.1988	399.8460

n: accumulated potential water loss during the dry season (L_a , mm) per unit of soil water holding capacity (Ac, mm) (equation 20). *p*: accumulated potential water loss during the wet season (L_w , mm) per unit of soil water holding capacity (Ac, mm) (equation 21). *x*: accumulated potential water loss at the last period of the wet season (L_3 , mm) per unit of soil water holding capacity (A_c , mm) (equation 21). *x*: accumulated potential water loss at the last period of the wet season (L_3 , mm) per unit of soil water holding capacity (A_c = 125 mm) (equation 22).

Table 7 - Values of the auxiliary parameters $(Ld_1, Ld_2, Lw_1, Lw_2, n_1, n_2, p_1, p_2, x_1 \text{ and } x_2)$, the accumulated potential water losses in February and November $(L_2 \text{ and } L_{11}, \text{ mm})$, for two wet seasons (k=2), using the proposed procedure (Table 5). Petrolina-PE, Brazil (year: 1976).

$Ld_1(mm)$	$Lw_1 \text{ (mm)}$	n_{1}	\mathcal{P}_1	x_{1}	$L_2 \text{ (mm)}$
815.5171	3.1795	6.5241	0.0254	3.4902	436.2771
$Ld_2 \text{ (mm)}$	Lw_2 (mm)	n_{2}	\mathcal{P}_2	x_2	L ₁₁ (mm)
264.5505	5.2429	2.1164	0.0419	3.1704	396.2967

 n_1 and n_2 : accumulated potential water loss during the first and second dry seasons (Ld_1 and Ld_2 , mm) per unit of soil water holding capacity (Ac, mm) (equation 20). p_1 and p_2 : accumulated potential water loss during the first and second wet seasons (Lw_1 and Lw_2 , mm) per unit of soil water holding capacity (Ac, mm) (equation 21). x_1 and x_2 : accumulated potential water loss at the last period of the first and second wet seasons (L_2 , and L_{11} , mm) per unit of soil water holding capacity (A_2 , mm) (equation 21). x_1 and x_2 : accumulated potential water loss at the last period of the first and second wet seasons (L_2 , and L_{11} , mm) per unit of soil water holding capacity (A_2 = 125 mm) (equation 23).

[]	Period	
			•	1]
		Wet se	eason 1	23	
					$\lambda = x_1 \text{ and } \alpha = y_k + p_1$
		Dry se	ason 1	4	
		Diy Sc		5	$\lambda = x_1 + n_1 \text{ and } \alpha = y_1$
		Wet se	ason 2	6	
		000000	,450H 2	7	$\lambda = x_2$ and $\alpha = y_1 + p_2$
		Dry se	ason 2	8	
		B13.00	400112	9	$\lambda = x_2 + n_2$ and $\alpha = y_2$
<u>e</u>			_	10	
S.		Wet se	eason 3	11	
one cycle				12	$\lambda = x_3 \text{ and } \alpha = y_2 + p_3$
등		_	_	13	
		Dry se	ason 3	14	
				15	$\lambda = x_3 + n_3 \text{ and } \alpha = y_3$
		\A/ot oo	aaan k	360]
	vvel se	eason k	361	$\lambda = x_k$ and $\alpha = y_3 + p_k$	
	Dry oo	ooon k	362		
		Diyse	ason k	363	$\lambda = x_k + n_k$ and $\alpha = y_k$
		Wet se	acon 1	364	
		vvel se		365	
			1		

Figure 5 - A schematic example to illustrate the procedure of beginning the cyclic soil water balance, for arid and semi-arid areas, with *k* dry seasons.

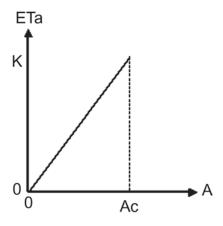


Figure 6 - Hypothetical relationship between ETa and A (Thornthwaite and Mather, 1955).

References

- Alley, W.M. 1984. On the treatment of evapotranspiration, soil moisture accounting, and aquifer recharge in monthly water balance models. Water Resources Research 20: 1137-1149.
- Black, P.E. 1996. Watershed Hydrology. 2ed. CRC Press, Boca Raton, FL, USA. 408p.
- Bruno, I.P.; Silva, A.L.; Reichardt, K.; Dourado-Neto, D.; Bacchi, O.O.S.; Volpe, C.A. 2007. Comparison between climatological and field water balances for a coffee crop. Scientia Agricola 64: 215-220.
- Dunne, T.; Leopold, L.B. 1970. Water in Environmental Planning. W.H. Freeman, San Francisco, CA, USA. 818p.
- Eaton, T.T. 1995. Estimating groundwater recharge using a modified soil-water budget method. In: Proceedings of AWRA. Wisconsin Nineteenth Annual Conference AWRA, Middleburg, VA, USA, p.18.
- Howard, K.W.F; Lloyd, J.W. 1979. The sensitivity of parameters in the Penman evaporation equations and direct recharge balance. Journal of Hydrology 41: 329-344.
- Krohelski, J.T.; Bradbury, K.R.; Hunt, R.J.; Swanson, S.K. 2000. Numerical simulation of groundwater flow in Dane County, Wisconsin. Wisconsin Geological and Natural History Survey, Madison, WI, USA, p.31. (Bulletin 98).
- Martin, T.N.; Dourado-Neto, D.; Storck, L.; Burael, P.; Santos, E.A. 2008. Regiões homogêneas e tamanho de amostra para atributos do clima no estado de São Paulo, Brasil. Ciência Rural 38: 690-697.
- Mendonça, P.V.E. 1958. Sobre o novo método de balance hídrico de Thornthwaite e Mather. In: Congresso Luso-Espanhol Para El Progresso De Las Ciencias 24, [sn], Madrid, Spain. p.415-425.
- Rushton, K.R.; Eilers, V.H.M.; Carter, R.C. 2006. Improved soil moisture balance methodology for recharge estimation. Journal of Hydrology 318: 379-399.
- Rushton, K.R.; Ward, C. 1979. The estimation of groundwater recharge. Journal of Hydrology 41: 345-361.
- Silva, A.L.; Roveratti, R.; Reichardt, K.; Bacchi, O.O.S.; Timm, L.C.; Bruno, I.P.; Oliveira, J.C.M.; Dourado-Neto, D. 2006. Variability of Water Balance Components in a Coffee Crop Grown in Brazil. Scientia Agricola 63: 105-114.
- Sparovek, G.; Jong Van Lier, Q.; Dourado-Neto, D. 2007. Computer assisted Köppen climate classification for Brazil. International Journal of Climatology 27: 257-266.
- Steenhuis, T.; Van der Molen, W. 1986. The Thornthwaite-Mather procedure as a simple engineering method to predict recharge. Journal of Hydrology 84: 221-229.
- Swanson, S.K. 1996. A comparison of two methods used to estimate groundwater recharge in Dane County, Wisconsin. M.Sc. Dissertation. University of Wisconsin, Madison, WI, USA.
- Thornthwaite, C.W.; Mather, J.R. 1957. Instructions and tables for computing potential evapotranspiration and the water balance. Publication in Climatology 10: 185-311.

Thornthwaite, C.W.; Mather, Jr. 1955. The Water Balance. Laboratory of Climatology, Centerton, NJ, USA.

Appendix A

The derivation of the basic equation of estimating the soil water storage

The Thornthwaite and Mather (1955) method is based on the following assumption (Figure 6):

$$\frac{dB}{dt} = K \cdot \frac{A}{A_C}$$
[A1]

where

$$K = ETo = \frac{L}{T}$$
[A2]

$$A = A_c - B$$
 [A3]

where L and B stand for the accumulated potential water loss (mm).

Substituting [A2] and [A3] in [A1] and rewriting in convenient form:

$$\int_{0}^{L} \frac{1}{A_{c} - B} dB = \frac{L}{T \cdot A_{c}} \int_{0}^{T} dt$$
 [A4]

The integral solution becomes:

$$\left[-\ln\left(\frac{1}{A_{C}-B}\right)\Big|_{0}^{L}\right] = \frac{L}{T.A_{C}}\left(t\Big|_{0}^{T}\right)$$
[A5]

Then

$$A = A_C e^{-\frac{L}{A_C}}$$
[A6]

Appendix B

The proposed procedure for two dry and wet seasons Applying equation (13) for the two dry and wet seasons case:

$$y_2 + p_1 = e^{-x_1}$$
 [B1]

$$y_1 = e^{-(x_1 + n_1)}$$
 [B2]

$$y_1 + p_2 = e^{-x_2}$$
 [B3]

$$y_2 = e^{-(x_2 + n_2)}$$
 [B4]

Combining the equations (B1) and (B2) and (B3) and (B4):

$$p_1 = e^{-x_1} - e^{-(x_2 + n_2)}$$
[B5]

$$p_2 = e^{-x_2} - e^{-(x_1 + n_1)}$$
[B6]

Rewriting the equations (B5) and (B6) in convenient forms:

$$e^{-x_1} - e^{-n_2} \cdot e^{-x_2} = p_1$$
 [B7]

$$-e^{-n_1} \cdot e^{-x_1} + e^{-x_2} = p_2$$
 [B8]

Then, by Kramer's rule:

$$Dp = \begin{vmatrix} 1 & -e^{-n_2} \\ -e^{-n_1} & 1 \end{vmatrix} = 1 - e^{-(n_1 + n_2)}$$
[B9]

$$D_{1} = \begin{vmatrix} p_{1} & -e^{-n_{2}} \\ p_{2} & 1 \end{vmatrix} = p_{1} + p_{2} \cdot e^{-n_{2}}$$
[B10]

$$D_2 = \begin{vmatrix} 1 & p_1 \\ -e^{-n_1} & p_2 \end{vmatrix} = p_2 + p_1 \cdot e^{-n_1}$$
[B11]

$$e^{-x_1} = \frac{D_1}{Dp} = \frac{p_1 + p_2 \cdot e^{-n_2}}{1 - e^{-(n_1 + n_2)}}$$
[B12]

$$e^{-x_2} = \frac{D_2}{Dp} = \frac{p_2 + p_1 \cdot e^{-n_1}}{1 - e^{-(n_1 + n_2)}}$$
[B13]

$$x_1 = -\ln\left[\frac{p_1 + p_2 \cdot e^{-n_2}}{1 - e^{-(n_1 + n_2)}}\right] (\text{cf. eq. 22})$$
[B14]

$$x_2 = -\ln\left[\frac{p_2 + p_1 e^{-n_1}}{1 - e^{-(n_1 + n_2)}}\right]$$
[B15]

Appendix C

The proposed procedure for three dry and wet seasons Applying equation (13) for the three dry and wet seasons case:

$$y_3 + p_1 = e^{-x_1}$$
 [C1]

$$y_1 = e^{-(x_1 + n_1)}$$
 [C2]

$$y_1 + p_2 = e^{-x_2}$$
 [C3]

$$y_2 = e^{-(x_2 + n_2)}$$
 [C4]

$$y_2 + p_3 = e^{-x_3}$$
 [C5]

$$=e^{-(x_3+n_3)}$$
 [C6]

Combining the equations [C1] and [C2], [C3] and [C4] and [C5] and [C6]:

$$p_1 = e^{-x_1} - e^{-(x_3 + n_3)}$$
[C7]

$$p_{2} = e^{-x_{2}} - e^{-(x_{1} + n_{1})}$$
[C8]

$$p_3 = e^{-x_3} - e^{-(x_2 + n_2)}$$
[C9]

Rewriting the equations [C7], [C8] and [C9] in convenient forms:

$$e^{-x_1} - e^{-n_3} \cdot e^{-x_3} = p_1$$
 [C10]

$$-e^{-n_1} \cdot e^{-x_1} + e^{-x_2} = p_2$$
 [C11]

$$-e^{-n_2} \cdot e^{-x_2} + e^{-x_3} = p_3$$
 [C12]

Then, by Kramer's rule:

 y_3

$$Dp = \begin{vmatrix} 1 & 0 & -e^{-n_3} \\ -e^{-n_1} & 1 & 0 \\ 0 & -e^{-n_2} & 1 \end{vmatrix} = 1 - e^{-(n_1 + n_2 + n_3)}$$
 [C13]

Sci. Agric. (Piracicaba, Braz.), v.67, n.1, p.87-95, January/February 2010

$$D_{1} = \begin{vmatrix} p_{1} & 0 & -e^{-n_{3}} \\ p_{2} & 1 & 0 \\ p_{3} & -e^{-n_{2}} & 1 \end{vmatrix} = p_{1} + p_{2} \cdot e^{-(n_{2} + n_{3})} + p_{3} \cdot e^{-n_{3}}$$
[C14]

$$D_{2} = \begin{vmatrix} 1 & p_{1} & -e^{-n_{3}} \\ -e^{-n_{1}} & p_{2} & 0 \\ 0 & p_{3} & 1 \end{vmatrix} = p_{2} + p_{3} \cdot e^{-(n_{1}+n_{3})} + p_{1} \cdot e^{-n_{1}} [C15]$$

$$D_{3} = \begin{vmatrix} 1 & 0 & p_{1} \\ -e^{-n_{1}} & 1 & p_{2} \\ 0 & -e^{-n_{2}} & p_{3} \end{vmatrix} = p_{3} + p_{1} \cdot e^{-(n_{1}+n_{2})} + p_{2} \cdot e^{-n_{2}} [C16]$$

$$e^{-x_1} = \frac{D_1}{Dp} = \frac{p_1 + p_2 \cdot e^{-(n_2 + n_3)} + p_3 \cdot e^{-n_3}}{1 - e^{-(n_1 + n_2 + n_3)}}$$
[C17]

$$e^{-x_2} = \frac{D_2}{Dp} = \frac{p_1 \cdot e^{-n_1} + p_2 + p_3 \cdot e^{-(n_1 + n_3)}}{1 - e^{-(n_1 + n_2 + n_3)}}$$
[C18]

$$e^{-x_3} = \frac{D_3}{Dp} = \frac{p_1 \cdot e^{-(n_1 + n_2)} + p_2 \cdot e^{-n_2} + p_3}{1 - e^{-(n_1 + n_2 + n_3)}}$$
[C19]

and

$$x_{1} = -\ln\left[\frac{p_{1} + p_{2}.e^{-(n_{2}+n_{3})} + p_{3}.e^{-n_{3}}}{1 - e^{-(n_{1}+n_{2}+n_{3})}}\right] \text{ (cf. eq. 23)}$$
[C20]

$$x_{2} = -\ln\left[\frac{p_{1} \cdot e^{-n_{1}} + p_{2} + p_{3} \cdot e^{-(n_{1} + n_{3})}}{1 - e^{-(n_{1} + n_{2} + n_{3})}}\right]$$
[C21]

$$x_{3} = -\ln\left(\frac{p_{1}.e^{-(n_{1}+n_{2})} + p_{2}.e^{-n_{2}} + p_{3}}{1 - e^{-(n_{1}+n_{2}+n_{3})}}\right)$$
[C22]